# Texas Department of Transportation Technical Provisions for Southern Gateway Design-Build Project

Attachment 2-1
Work Breakdown Structure Requirements

The Project Baseline Schedule shall be organized consistent with the WBS shown in Table 1. Additional WBS elements and levels may be added with TxDOT's approval.

The Schedule of Values shall be the rollup of all Payment Activities to the WBS Level 3, 4, or 5 as appropriate.

#### **Table 1: WBS Minimum Requirements**

#### 1 [Name of Project]

## 1.1. Project Administration

- 1.1.1. Mobilization
  - 1.1.1.1. (By DB Contractor entity)
- 1.1.2. Administrative Submittals and Permitting
  - 1.1.2.1. (By Governmental Agency)
    - 1.1.2.1.1. (By Specific Permit/Submittal Requirement)

### 1.2. Right of Way Acquisition

- 1.2.1. Acquisition by TxDOT
  - 1.2.1.1. (By Parcel No.)
- 1.2.2. Acquisition by DB Contractor
  - 1.2.2.1. (By Parcel No.)

#### 1.3. Utility Adjustments

- 1.3.1. Utility Coordination
  - 1.3.1.1. Administration and Planning
    - 1.3.1.1.1 Site Utility Engineering
    - 1.3.1.1.2. Conceptual Design
  - 1.3.1.2. (By Owner)
    - 1.3.1.2.1. Master Agreements
    - 1.3.1.2.2. Utility Assemblies
- 1.3.2. Utility Relocations
  - 1.3.2.1. (By Owner)
    - 1.3.2.1.1. (By Line No.)

#### 1.4. Design

- 1.4.1. General Activities and Field Work
  - 1.4.1.1. Design Mobilization
  - 1.4.1.2. Schematics
  - 1.4.1.3. Survey Work
  - 1.4.1.4. Geotechnical Investigations
  - 1.4.1.5. Additional Field Investigations
- 1.4.2. Develop Specifications
  - 1.4.2.1. (By Discipline)
- 1.4.3. Geotechnical Design
  - 1.4.3.1. General
  - 1.4.3.2. Earthwork Geotech
  - 1.4.3.3. Bridge Geotech
  - 1.4.3.4. Culvert Geotech
  - 1.4.3.5. Wall Geotech
- 1.4.4. Pavement Design
  - 1.4.4.1. Data Analysis and Draft Report
  - 1.4.4.2. Final Design and Report

### 1.4. Design (Continued)

- 1.4.5. Drainage Design
  - 1.4.5.1. Hydrologic and Hydraulic Design
  - 1.4.5.2. Preliminary System Design
  - 1.4.5.3. Detailed Drainage Design
- 1.4.6. Roadway Design
  - 1.4.6.1. Alignments
  - 1.4.6.2. Sections
  - 1.4.6.3. Detailed Design
- 1.4.7. Bridge Design
  - 1.4.7.1. Establish Criteria and Procedures
  - 1.4.7.2. Bridge layouts
  - 1.4.7.3. Substructure Design
  - 1.4.7.4. Superstructure Design
- 1.4.8. Retaining Wall Design
  - 1.4.8.1. Establish Criteria and Procedures
  - 1.4.8.2. Fill Wall Design
  - 1.4.8.3. Cut Wall Design
- 1.4.9. Traffic Management
  - 1.4.9.1. (By Phase)
- 1.4.10. Environmental Design
  - 1.4.10.1. Erosion Control/SWPPP
  - 1.4.10.2. Noise Wall Design
  - 1.4.10.3. Wetland and habitat Mitigation
  - 1.4.10.4. TCEQ Best Management Practices
- 1.4.11. Landscape and Aesthetic Design
  - 1.4.11.1. Landscape Design
  - 1.4.11.2. Aesthetic Design
- 1.4.12. Electrical Design
  - 1.4.12.1. Illumination
  - 1.4.12.2. Traffic Signals
- 1.4.13. ITS & TCS Design
  - 1.4.13.1. Duct Bank System & Power Supply
  - 1.4.13.2. ITS/TCS Equipment & Structures
- 1.4.14. Signage and Marking Design
  - 1.4.14.1. Overhead
  - 1.4.14.2. Small signs and pavement markings
- 1.4.15. Local Enhancements
  - 1.4.15.1. Establish Criteria and Procedures
  - 1.4.15.2. Bridge layouts
  - 1.4.15.3. Substructure Design
  - 1.4.15.4. Superstructure Design
  - 1.4.15.5. Fire Life Safety Design
- 1.4.16. Design Packages
  - 1.4.16.1. Package Preparation
  - 1.4.16.2. QA/QC Review
  - 1.4.16.3. Submittal
  - 1.4.16.4. TxDOT/IE Reviews
  - 1.4.16.5. Comment Resolution

#### 1.5. Construction

- 1.5.1. General
- 1.5.2. Material Submittals, Procurement and Long-lead Items
- 1.5.3. Mobilization
- 1.5.4. Administration
- 1.5.5. Quality Control
- 1.5.6. By Phase or Work Area
  - 1.5.6.1. Removals
    - 1.5.6.1.1. Building Removals
    - 1.5.6.1.2. ROW Preparation
    - 1.5.6.1.3. Roadway Removals
    - 1.5.6.1.4. Bridge Removals
  - 1.5.6.2. Earthwork
    - 1.5.6.2.1. Topsoil Stripping and Placing
    - 1.5.6.2.2. Excavation
    - 1.5.6.2.3. Embankment
    - 1.5.6.2.4. Special Geotechnical Measures
  - 1.5.6.3. Landscaping
    - 1.5.6.3.1. Seeding and Sodding
    - 1.5.6.3.2. Fertilizer and Watering
    - 1.5.6.3.3. Special Aesthetic Landscaping (if applicable)
  - 1.5.6.4. Subgrade Treatment and Base
    - 1.5.6.4.1. Lime Treatment
    - 1.5.6.4.2. Flexible Base
  - 1.5.6.5. Pavement
    - 1.5.6.5.1. Asphalt Pavement
    - 1.5.6.5.2. Concrete Pavement
    - 1.5.6.5.3. Curb & Gutter
    - 1.5.6.5.4. Driveways
    - 1.5.6.5.5. Sidewalks and Median Paving
  - 1.5.6.6. Retaining Walls
    - 1.5.6.6.1. (By Wall No.)
  - 1.5.6.7. Bridges
    - 1.5.6.7.1. (By Bridge No.)
  - 1.5.6.8. Drainage
    - 1.5.6.8.1. Culverts
    - 1.5.6.8.2. Storm Sewer
    - 1.5.6.8.3. Riprap
  - 1.5.6.9. Traffic Control and Temporary Work
    - 1.5.6.9.1. Barricades, Signs & Traffic Handling
    - 1.5.6.9.2. Erosion Control
    - 1.5.6.9.3. Detour Construction/Removal
    - 1.5.6.9.4. Portable Traffic Barrier
    - 1.5.6.9.5. Workzone Pavement Marking
    - 1.5.6.9.6. Temporary Bridges
    - 1.5.6.9.7. Temporary Walls/Shoring
    - 1.5.6.9.8. Temporary Drainage
    - 1.5.6.9.9. Temporary Illumination

## 1.5. Construction (Continued)

1.5.6.10. Permanent Barriers

- 1.5.6.10.1. Permanent Concrete Barriers
- 1.5.6.10.2. Metal Beam Guard Fence
- 1.5.6.10.3. Crash Attenuators
- 1.5.6.11. Signals and Illumination
  - 1.5.6.11.1. Roadway Illumination
  - 1.5.6.11.2. High Mast Illumination
  - 1.5.6.11.3. Electrical Services
  - 1.5.6.11.4. Traffic Signals
- 1.5.6.12. ITS/TCS
  - 1.5.6.12.1. Duct Bank System
  - 1.5.6.12.2. Equipment Foundations
  - 1.5.6.12.3. Support Structures and Equipment
- 1.5.6.13. Permanent Signing and Marking
  - 1.5.6.13.1. Overhead Sign Structures
  - 1.5.6.13.2. Small Signs
  - 1.5.6.13.3. Pavement Markings
- 1.5.6.14. Environmental Mitigation
  - 1.5.6.14.1. Noise Walls
  - 1.5.6.14.2. Wetland and Habitat Mitigation
- 1.5.6.15. Hazardous Materials
  - 1.5.6.15.1. Site Assessments
  - 1.5.6.15.2. Remediation
- 1.5.6.16. Maintenance during Construction
  - 1.5.6.16.1. O&M of the roadway alignments
  - 1.5.6.16.2. O&M of the Project ROW other than roadway alignments
- 1.5.6.17. Local Enhancements
  - 1.5.6.17.1.

#### 1.6. Close-out

- 1.6.1. Inspections
- 1.6.2. Punch List
- 1.6.3. Closing Documentation
  - 1.6.3.1. Record Documents
  - 1.6.3.2. Maintenance Records
  - 1.6.3.3. Warranty Documents
- 1.6.4. Substantial Completion
- 1.6.5. Final Acceptance

# Texas Department of Transportation Technical Provisions for Southern Gateway Design-Build Project

Attachment 6-1
Utility Adjustment Forms



**Utility Installation Request** 

PERMIT NUMBER				
GLOBAL POSITIONING SYSTEM COORDINATES (GPS) NORTH AMERICAN DATUM 1983, (1993 ADJUSTMENT) IN DECIMAL DEGREES(DD)				
	LATITUDE (DD)	LONGITUDE (DD)		
BEGIN				
END				

We will construct and maintain the line on the highway right of way as shown on the attached drawing and in accordance with the rules, regulations and policies of the Texas Department of Transportation (TxDOT), and all governing laws, including, but not limited to, the "Texas Engineering Practice Act," "Federal Clean Water Act," the "National Endangered Species Act," "Americans with Disabilities Act," and the "Federal Historic Preservation Act." Upon request by TxDOT at any time, we will submit to TxDOT proof of compliance with all governing laws, rules and regulations before commencement of construction. Plans shall include the design, proposed location, vertical elevations, and horizontal alignments of the facility based on the department's survey datum, the relationship to existing highway facilities and the right of way line, traffic safety and access procedures, and location of existing utilities that may be affected by the proposed utility facility. The location and description of the proposed line and appurtenances is more fully shown by a complete set of drawings attached to this Utility Installation Request (Request). We will give plans to TxDOT for each future proposed modification or expansion to our facility and TxDOT will have 30 days to review and approve the plans prior to commencement of the work. A new Request may be required as a condition of approval. Our organization will use Best Management Practices to minimize erosion and sedimentation resulting from the proposed installation, and we will revegetate the project area as indicated under "Revegetation Special Provisions." We will also ensure that traffic control measures complying with applicable portions of the Texas Manual of Uniform Traffic Control Devices will be installed and maintained for the duration of this installation.

When installing, modifying or maintaining our utility on controlled access facilities, we shall conform to the Texas Transportation Code, Title 6 Roadways, Chapter 203, Subchapter C, Control of Access, §203.031 (http://www.statutes. legis.state.tx.us/). We shall limit access for servicing this installation to access via (a) frontage roads where provided, (b) nearby or adjacent public roads or streets, (c) trails along or near the highway right of way lines, connecting only to an intersecting road; from any one or all of which entry may be made to the outer portion of the highway right of way for normal service and maintenance operations. Our rights of access to the through traffic roadways and ramps shall be subject to the same rules and regulations that apply to the general public.

It is expressly understood that TxDOT does not purport hereby to grant any right, claim, title or easement in or upon highway right of way. TxDOT may require us to relocate this line, subject to the provisions of governing laws, by giving us at least 30 days written notice. We understand a new Request will be required for the relocation. We will notify TxDOT prior to commencement of any operation which requires pruning of trees so that TxDOT may provide specifications to govern performance of work, including trimming, topping, tree balance, type of cuts, painting cuts and



clean up. We understand that these specifications are intended to preserve TxDOT's considerable investment in highway beautification plantings and by reducing damage due to trimming and to protect known endangered species.

Our installation shall not damage any part of the roadway structure or associated appurtenances. We will make adequate provisions to cause minimum inconveniences to the traveling public and adjacent property owners. We will not open-cut driveways or intersecting roadways without specific written permission from the owner.

Following approval, we will begin construction on or after	
	Month / Day / Year

We understand TxDOT may place additional provisions and requirements as listed below, based upon, but not limited to, the type of utility being installed, local site conditions, soil types and traffic.

Additional Provisions and Requirements (for TxDOT input only)
General Special Provisions:
Are attached.
Are not attached.
As-built Plans/Certifications of Construction:
Are required and shall be certified as accurate by an authorized representative of the company.
Are required and shall be signed and sealed by a State of Texas Licensed Professional Engineer.
Are not required
Certification that utility was installed as approved
<ul> <li>Re-vegetation Special Provisions: In order to minimize erosion and sedimentation resulting from the proposed installation, the project area will be re-vegetated:</li> </ul>
☐ In accordance with TxDOT's Standard Specification Item 164 which specifies the appropriate grass seed mix to be used; <b>or</b>
As indicated on the attachment.
TxDOT Representative to be notified 48 hours prior to beginning construction:

If approved, we understand we will assume all risks associated with this installation within the TxDOT right of way. These risks include injuries to our workers, damage to contiguous utility lines that may be in the area and injuries or damage resulting from our failure to properly install and maintain the line.

If the character, use or function of our installation is materially changed from that approved under this Request, we will notify TxDOT within 30 days after the change. In the event of a voluntary or involuntary loss of public utility status, or other legal authority for longitudinal placement of the utility facility in the highway, or there is an abandonment of the facility without the approval of TxDOT, we will, at our expense, remove the unauthorized portion of the facility from the right of way.

If installation of the line is not begun prior to the 91st calendar day from date of issuance, we acknowledge that, unless otherwise extended, TxDOT's approval of this Request will automatically **expire**, and we will be required to resubmit our Request. All Request submissions, whether due to expiration of approval under this paragraph or new Requests for modifications and relocations shall be in accordance with the governing laws, rules, regulations and policies existing at the time of submission. In the event we fail to comply with any or all of the requirements as set forth in this Request, the State may take such action as it deems appropriate to compel our compliance.

By signing as/for the requestor below, I certify that I am authorized to represent the requestor, that I agree to the provisions and requirements included in this Utility Installation Request, and our commencement of construction will further attest to our review and acceptance of said additional provisions and requirements.



	REQUESTOR			APPROVED BY TXI	DOT
Date:			Date:		
By:			Ву:		
Signature:			Signature:		
Title:			Title: District Eng	ineer (or designee)	
Address:			Address:		
City	State	Zip Code	City	State	Zip Code
( )			( )		
Area Code	Telephone Num	ber	Area Code	Telephone Num	ber

# **GENERAL SPECIAL PROVISION**

1. Requestor agrees to perform all project coordination, scheduling, notifications, permit requirements and submittals through TxDOT's designated Design Build Contractor listed below:

[Insert contractors contact information]

County:	
ROW CSJ No.:	
Const. CSJ No.:	
Highway:	
Fed. Proj. No.:	
Limits:	to

# **EXHIBIT A**

PLANS, SPECIFICATIONS, COST ESTIMATES AND ALLOCATION

County:	
ROW CSJ No.:	
Const. CSJ No.:	
Highway:	
Fed. Proj. No.:	
Limits:	to

# **EXHIBIT B**

# UTILITY ADJUSTMENT AGREEMENT AMENDMENT (SPD ROW-U-UAAA-DM)

County:	
ROW CSJ No.:	
Const. CSJ No.:	
Highway:	
Fed. Proj. No.:	
Limits:	to


# **EXHIBIT A**

PLANS, SPECIFICATIONS, COST ESTIMATES AND ALLOCATION

County:	
ROW CSJ No.:	
Const. CSJ No.:	
Highway:	
Fed. Proj. No.:	
Limits:	to

# **EXHIBIT B**

# UTILITY ADJUSTMENT AGREEMENT AMENDMENT (SPD ROW-U-UAAA-OM)



County:	
ROW CSJ No.:	
Const. CSJ No.:	
Highway:	
Fed. Proj. No.:	
Limits:	to

## **EXHIBIT C**

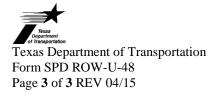
# STATEMENT COVERING CONTRACT WORK



# STATEMENT COVERING UTILITY CONSTRUCTION CONTRACT WORK


(AS APPEARING IN ESTIMATE)

		U	J-No
Distric	et: _		
County	y: _		ROW CSJ No.:
Federa	ıl Pı	roject No.:	Highway No.:
fully c	ogn	izant of the facts and make the follow	entative of, hereinafter referred to as <b>Owner</b> , am ing statements in respect to work which will or may be atte to which this statement is attached.
adequa	ately	_	ner to contract this adjustment, or Owner is not eccessary work on this project with its own forces to the
		Procedure to be	Used in Contracting Work
☐ A			applished through open advertising and contract is to be idder who submits a proposal in conformity with the ne work to be performed.
□ B		known qualified contractors and such	ished by circulating to a list of pre-qualified contractors or a contract is to be awarded to the lowest qualified bidder by with the requirements and specifications for the work to contractors are listed below:
		1	
		2	
		3	
		4	
		5	
		regularly performed for Owner and	n existing continuing contract under which certain work is under which the lowest available costs are developed. (If to be done under an existing contract, give detailed
	).	The utility proposes to contract outs	ide the foregoing requirements and therefore evidence in



support of its proposal is attached to the estimate in order to obtain the concurrence of the State, and the Federal Highway Administration Division Engineer where applicable, prior to taking action thereon (approval of the agreement shall be considered as approval of such proposal).


	taking action thereon (approval of the ag proposal).	reement shall be considered as approval o	of such
E.	The utility plans and specifications, with construction contract awarded by the State.	the consent of the State, will be included	in the
[Signatur	re of Officer/Representative]	Date	
Title of	Officer/Representative]		



# **DBA UTILITY ADJUSTMENT CHECKLIST**


(To be included with Utility Assembly Submittal)

	U-No.: _		
District:			
Utility Owner:			
County(ies):			
CSJ No(s).:	R C		
Project Limits:	to		
Federal ROW Project No.:	to		
Reimbursement ( <i>check one</i> (1)	hor): Actual Cost	Lump Sum	Non-Reimbursable
Alternate Procedure Approval 1		Lump Sum 🗀	Non-Kennoursable
Alternate Procedure Approvari	Date		
Description of Work (Approxim	nate from/to stationing a	and line type):	
1 11	, o	21 /	
Estimated Start Date:		, 20_	
Estimated Completion or Durat	ion:	, 20_	
Estimated Total Adjustment Co	osts:	\$ <u>0.00</u>	
Estimated Betterment (in dollar	rs and calculated %):	\$ <u>0.00</u>	<u>0%</u>
Estimated Accrued Depreciation	n:	\$ <u>0.00</u>	
Estimated Salvage:		\$ <u>0.00</u>	
Credits and Vouchers:		\$ <u>0.00</u>	
Eligibility Ratio (calculated an	d supported %)	\$ <u>0.00</u>	<u>0%</u>
Noteworthy Issues/Items:			




# **ASSEMBLY PACKAGE**

1.	Have the required number of Utility Adjustment Assemblies of which the TxDOT Copy is coded, been submitted?			f which the TxDOT Copy is color
	Yes	No 🗌	N/A	
2.	Have the following forms bee	n submitted?		
	PUAA/UAAA: UJUA: Statement - Contract Work: U-1 Affidavit: Quitclaim Deed: UM/UDC Sign Off:	Yes	No	N/A
3.	Are all forms submitted comp Adjustment?	lete and correct t	for the situation/	circumstance of the Utility
	Yes 🗌	No 🗌	N/A	
TRAI	NSMITTAL MEMO			
4.	If the Adjustment has unique clarifications?	characteristics, d	oes the transmit	tal include explanations and
	Yes 🗌	No 🗌	N/A	
5.	Has a recommendation for app	proval been state	d?	
	Yes 🗌	No 🗌	N/A	
6.	If the Utility Adjustment is in percentages in each jurisdiction			Jurisdictional Boundary), have the
	Yes 🗌	No 🗌	N/A	




## **UTILITY ADJUSTMENT AGREEMENT**

7.	Yes	No   No	N/A	
8.	Has the Utility consultar Utility Manager (UM)?	nt-engineering contract l	peen reviewed and approved by DB C	ontractor's
	Yes 🗌	No 🗌	N/A	
UTIL	ITY ADJUSTMENT PLA	ANS AND SPECIFICA	TIONS	
9.	Plans folded so as to fit	into 8.5" x 11" file?		
	Yes 🗌	No 🗌	N/A	
10.	Have the Utility Adjustr	nents been designed for	the Proposed Configuration?	
	Yes 🗌	No 🗌	N/A	
11.	Project or vicinity plan	provided?		
	Yes 🗌	No 🗌	N/A	
12.	Have the plans for the U(PE)?	Itility Adjustment been s	ealed by a Registered Professional En	ngineer
	Yes 🗌	No 🗌	N/A	
13.			the plans verifying review and approver Owner Managed or DB Contracto	
	Yes 🗌	No 🗌	N/A	
14.	Backfill requirements m	net (item 400 referenced)	?	
	Yes 🗌	No 🗌	N/A	
15.	If excavation is required	l, do the plans included a	note on OSHA trench excavation pro	otection?
	Yes 🗌	No 🗌	N/A	
16.	Is a note provided in the	plans that the adjustme	nt will conform with the TMUTCD?	
	Yes 🗌	No 🗌	N/A	




17.	If the adjustment involves a plastic water, sanitary sewer, or gas line, has a metal detection was been included in the estimate or with detailed in the plans?			ction wire		
	Yes 🗌	No 🗌	N/A			
18.	Barlow's calculation mus to complete Barlow's for Design Factor = F. Maxis	t be provided by the u mula. S=Yield Strengt mum Operating Presso	ted for un-encased high pressure pipel cility owner. The following information h, Wall thickness = t, Outside Diameter are must also be given and compared to calculation must be shown with the su	n is required er = D, the		
	Yes 🗌	No 🗌	N/A			
19.	If the pipeline is un-encas	sed, is there adequate of	oating, wrapping and cathodic protect	ion?		
	Yes 🗌	No 🗌	N/A			
20.	Information on plans suff	icient and adequate to				
	Determine necessity and justification of proposed work?					
	Yes 🗌	No 🗌	N/A			
Demonstrate Utility Accommodation Rules compliance?						
	Yes 🗌	No 🗌	N/A			
	Indicate highway stationing, existing and proposed ROW, offsets from proposed ROW, existing and proposed grades, and edge of pavement lines?					
	Yes 🗌	No 🗌	N/A			
	Provide any other necessary or essential information such as pressure, flow, offset, type, condition, wall thickness, specifications etc.?					
	Yes 🗌	No 🗌	N/A			
21.	Is this Utility Adjustment project limits?	within ROW project	imits or directly related to work requir	ed within		
	Yes 🗌	No 🗌	N/A			
22.	Are any of the proposed u	ntility facilities installe	d longitudinally within a control of ac	cess?		
	Yes 🗌	No 🗌	N/A			




# **COST ESTIMATE**

23.	Has DB Contractor's Utility Design Coordinator located on the plans the major items of materia listed on the estimate by scaling or stationing?		
	Yes 🗌	No 🗌	N/A
24.	If the agreed sum method been provided?	d has been marked, has	a detailed, itemized estimate and matching plans
	Yes 🗌	No 🗌	N/A
25.	Is the estimate properly a	and adequately itemized	d and detailed?
	Yes 🗌	No 🗌	N/A
26.	Are overheads and loading	ngs checked for reasona	ableness?
	Yes 🗌	No 🗌	N/A
27.	Replacement utility ROV	W charges justified and	supported?
	Yes 🗌	No 🗌	N/A
28.	Eligibility ratio calculate	ed and recommended?	
	Yes 🗌	No 🗌	N/A
29.	Betterment credit applica	able?	
	Yes 🗌	No 🗌	N/A
	If yes, is credit calculated	d and applied properly?	
	Yes 🗌	No 🗌	N/A
30.	Accrued Depreciation cr	edit applicable?	
	Yes 🗌	No 🗌	N/A
	If yes, is credit calculated	d and applied properly?	




	Yes	No 🗌	N/A
31.	Salvage credit applicable? Yes □	No 🗌	N/A 🗌
	If yes, is credit applied proper	ly?	
	Yes 🗌	No 🗌	N/A
32.	Estimate extensions checked? Yes	No 🗌	N/A 🗌
AFFI	DAVIT OF PROPERTY INTE	REST	
33.	Proof of compensable property  Yes	y interest established by No	utility where applicable?
	If yes, according to the "Real	Property Interest" para	graph of the PUAA:
	Does the estimate detail reimb	oursement for "New Prop	perty" interest?
	Yes 🗌	No 🗌	N/A
	Does the estimate detail comp	ensation for relinquishin	g "Existing Property" interest?
	Yes 🗌	No 🗌	N/A
	Did the utility owner provide a costs or an agreed sum if new		will quitclaim their property interest at no are not being acquired?
	Yes 🗌	No 🗌	N/A
34.	Have the parcel ID numbers to	be Quitclaimed been id	entified?
	Yes 🗌	No 🗌	N/A
35.	Has the owner provided a sign Quitclaim Deed(s) been submit		tclaim, and has a copy of the correct
	Yes 🗌	No 🗌	N/A



# R.O.W. MAPS

36.	Approved and Yes	current ROW Maps on No		ice? N/A 🔲	
37.	Have the exist this assembly?	ing and proposed utility	facilities been plott	ted on the ROW map	and attached to
	Yes	] No [	1	N/A 🗌	
COMI	MENTS:	_			
Prepar	red by:	Utility Design Coordi	nator	Date	
		Othity Design Cooldi.	natoi	Date	
	nmended for val by:				
		Quality Control		Date	
Appro	ved by:	Trette M			
		Utility Manager		Date	



County:	
ROW CSJ No.:	
Const. CSJ No.:	
Highway:	
Fed. Proj. No.:	
Limits:	to

# UTILITY ADJUSTMENT AGREEMENT AMENDMENT (DB Contractor-Managed)

(Amenament No to Agreement No.:U	Amendment No	to Agreement No.:	U
----------------------------------	--------------	-------------------	---

THIS AMENDMENT TO PROJECT UTILITY ADJUSTMENT AGREEMENT (this "Amendment"), by and between, [DB Contractor] hereinafter identified as the "DB Contractor" and [Utility Owner], hereinafter identified as the "Owner", is as follows:

#### WITNESSETH


**WHEREAS**, the STATE of TEXAS, acting by and through the Texas Department of Transportation, hereinafter identified as "**TxDOT**", proposes to construct the project identified above (the "Project", as more particularly described in the "Original Agreement", defined below); and

**WHEREAS**, pursuant to that certain Design Build Agreement ("DBA") by and between TxDOT and the DB Contractor with respect to the Project, the DB Contractor has undertaken the obligation to design, construct, and potentially maintain the Project, including causing the removal, relocation, or other necessary adjustment of existing Utilities impacted by the Project (collectively, "Adjustment"); and

WHEREAS, the Owner and DB Contractor are parties to that certain executed Project Utility Adjustment Agreement (PUAA) designated by the "Agreement No." indicated above, as amended by previous amendments, if any (the "Original Agreement"), which provides for the Adjustment of certain Utilities owned and/or operated by the Owner (the "Owner Utilities"); and

WHEREAS, the parties are required to utilize this Amendment form in order to modify the Original Agreement to add the Adjustment of Owner Utilities facilities not covered by the Original Agreement; and

WHEREAS, the parties desire to amend the Original Agreement to add additional Owner Utility facility(ies), on the terms and conditions hereinafter set forth.




**NOW, THEREFORE**, in consideration of the agreements contained herein, the parties hereto agree as follows:

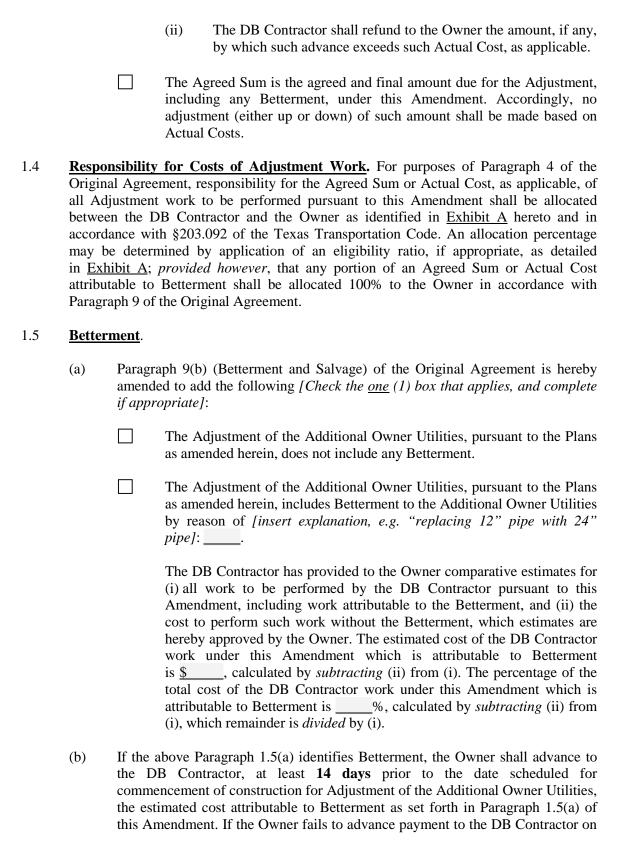
1. **Amendment**. The Original Agreement is hereby amended as follows:

#### 1.1 **Plans**.

- (a) The description of the Owner Utilities and the proposed Adjustment of the Owner Utilities in the Original Agreement is hereby amended to add the following Utility facility(ies) ("Additional Owner Utilities") and proposed Adjustment(s) to the Owner Utilities described in the Original Agreement [insert below a description of the affected facilities (by type, size and location) as well as a brief description of the nature of the Adjustment work to be performed (e.g., "adjust 12" waterline from approximately Highway Station 100+00 to approximately Highway Station 200+00)]:
- (b) The Plans, as defined in Paragraph 1 of the Original Agreement, are hereby amended to add thereto the Plans, specifications and cost estimates attached hereto as Exhibit A; and
- (c) The Plans attached hereto as Exhibit A, along with this Amendment, shall be submitted upon execution to TxDOT in accordance with Paragraph 2 of the Original Agreement, and Paragraph 2 shall apply to this Amendment and the Plans attached hereto in the same manner as if this Amendment were the Original Agreement. If the Owner claims an Existing Utility Property Interest for any of the Additional Owner Utilities, documentation with respect to such claim shall be submitted to TxDOT as part of this Amendment and the attached Plans, in accordance with Paragraph 15(a) of the Original Agreement.
- 1.2 **Reimbursement of Owner's Indirect Costs.** For purposes of Paragraph 6 of the Original Agreement, the following terms apply to the Additional Owner Utilities and proposed Adjustment:
  - (a) DB Contractor agrees to reimburse the Owner its share of the Owner's indirect costs (e.g., engineering, inspection, testing, ROW) as identified in <a href="Exhibit A">Exhibit A</a>. When requested by the Owner, monthly progress payments will be made. The monthly payment will not exceed 90% of the estimated indirect work done to date. Once the indirect work is complete, final payment of the eligible indirect costs will be made. Intermediate payments shall not be construed as final payment for any items included in the intermediate payment.
  - (b) The Owner's indirect costs associated with Adjustment of the Owner Utilities shall be developed pursuant to the method checked and described below [check only one (1) box]:
    - (1) Actual related indirect costs accumulated in accordance with:
      - (i) A work order accounting procedure prescribed by the applicable Federal or State regulatory body; or



			<ul> <li>(ii) Established accounting procedure developed by the Owner and which the Owner uses in its regula operations;</li> </ul>
			(either (i) or (ii) referred to as "Actual Cost"), or
			(2) The agreed sum of $\underline{\$}$ (" <b>Agreed Sum</b> ") as supported by the analysis of the Owner's estimated costs attached hereto as part of $\underline{Exhibi}$ $\underline{A}$ .
1.3	Advai	<u>icement</u>	t of Funds by Owner for Construction Costs.
	(a)	identif materi	recement of Owner's share, if any, of estimated costs. <u>Exhibit A</u> shale fy all estimated engineering and construction-related costs, including laboral, equipment and other miscellaneous construction items. <u>Exhibit A</u> shale entify the Owner's and DB Contractor's respective shares of the estimated
		estima	owner shall advance to the DB Contractor its allocated share, if any, of the sted costs for construction and engineering work to be performed by DE actor, in accordance with the following terms:
			The Adjustment of the Owner's Utilities does not require advancemen of funds.
			The Adjustment of the Owner's Utilities does require advancement of funds and the terms agreed to between the DB Contractor and Owner are listed below.
		[Inser Owner	t terms of advance funding to be agreed between DB Contractor and r.]
	(b)	Adjust	tment Based on Actual Costs or Agreed Sum.
		[Chec.	k the $\underline{one}$ (1) appropriate provision, if advancement of funds is required]:
			The Owner is responsible for its share of the DB Contractor Actual Cos for the Adjustment, including the identified Betterment. Accordingly upon completion of all Adjustment work to be performed by both parties pursuant to this Amendment:
			(i) The Owner shall pay to the DB Contractor the amount, if any, by which the Actual Cost of the Betterment (as determined in Paragraph 9(b)) <i>plus</i> the Actual Cost of Owner's share of the Adjustment (based on the allocation set forth in Exhibit A exceeds the estimated cost advanced by the Owner; or



or before the foregoing deadline, the DB Contractor shall have the option of commencing and completing (without delay) the Adjustment work without installation of the applicable Betterment. [Check the one (1) appropriate provision]: The estimated cost stated in Paragraph 1.5(a) of this Amendment is the agreed and final amount due for Betterment under this Amendment, and accordingly no adjustment (either up or down) of such amount shall be made based on actual costs. The Owner is responsible for the DB Contractor Actual Cost for the identified Betterment. Accordingly, upon completion of all Adjustment work to be performed by both parties pursuant to this Amendment, (i) the Owner shall pay to the DB Contractor the amount, if any, by which the Actual Cost of the Betterment (determined as provided below in this paragraph) exceeds the estimated cost advanced by the Owner, or (ii) the DB Contractor shall refund to the Owner the amount, if any, by which such advance exceeds such Actual Cost, as applicable. Any additional payment by the Owner shall be due within 60 days after the Owner's receipt of the DB Contractors invoice therefor, together with supporting documentation; any refund shall be due within 60 days after completion of the Adjustment work under this Amendment. The Actual Cost of Betterment incurred by the DB Contractor shall be calculated by multiplying (i) the Betterment percentage stated in Paragraph 1.5(a) of this Amendment, by (ii) the Actual Cost of all work performed by the DB Contractor pursuant to this Amendment (including work attributable to the Betterment), as invoiced by the DB Contractor to the Owner.


(c) The determinations and calculations of Betterment described in this Amendment shall exclude right of way acquisition costs. Betterment in connection with right of way acquisition is addressed in Paragraph 15 of the Original Agreement.

#### 1.6 **Miscellaneous**.

- (a) The Owner and the DB Contractor agree to refer to this Amendment, designated by the "Amendment No." and "Agreement Number" indicated on page 1 above, on all future correspondence regarding the Adjustment work that is the subject of this Amendment and to track separately all costs relating to this Amendment and the Adjustment work described herein.
- (b) [Include any other proposed amendments allowed by applicable Law.]

#### 2. General.


(a) All capitalized terms used in this Amendment shall have the meanings assigned to them in the Original Agreement, except as otherwise stated herein.



- (b) This Amendment may be executed in any number of counterparts. Each such counterpart hereof shall be deemed to be an original instrument but all such counterparts together shall constitute one (1) and the same instrument.
- (c) Except as amended hereby, the Original Agreement shall remain in full force and effect. In no event shall the responsibility, as between the Owner and the DB Contractor, for the preparation of the Plans and the Adjustment of the Owner Utilities be deemed to be amended hereby.
- (d) This Amendment shall become effective upon the later of (a) the date of signing by the last party (either the Owner or the DB Contractor) signing this Amendment, and (b) the completion of TxDOT's review and approval as indicated by the signature of TxDOT's representative below.

#### APPROVED BY:

TEXAS DEPARTMENT OF TRANSPORTATION	OWNER
By: [Printed Name]	By: [Print Name]
By:	By: By: Duly Authorized Representative Signature [Title] [Company]
Date:	Date:
	DB CONTRACTOR
	By: [Print Name]
	By:
	[Title] [Company]
	Date:



County:	
ROW CSJ No.:	
Const. CSJ No.:	
Highway:	-
Fed. Proj. No.:	
Limits:	to
NT AMENDMEN	T

# UTILITY ADJUSTMENT AGREEMENT AMENDMENT (Owner-Managed)

(Amendment No	to Agreement No.:	<u> </u>	ļ
---------------	-------------------	----------	---

THIS AMENDMENT TO PROJECT UTILITY ADJUSTMENT AGREEMENT (this "Amendment"), by and between, [DB Contractor] hereinafter identified as the "DB Contractor" and [Utility Owner], hereinafter identified as the "Owner", is as follows:

#### WITNESSETH

**WHEREAS**, the STATE of TEXAS, acting by and through the Texas Department of Transportation, hereinafter identified as "**TxDOT**", proposes to construct the project identified above (the "Project", as more particularly described in the "Original Agreement", defined below); and

WHEREAS, pursuant to that certain Design Build Agreement ("DBA") by and between TxDOT and the DB Contractor with respect to the Project, the DB Contractor has undertaken the obligation to design, construct, and potentially maintain the Project, including causing the removal, relocation, or other necessary adjustment of existing Utilities impacted by the Project (collectively, "Adjustment"); and

**WHEREAS**, the Owner and DB Contractor are parties to that certain executed Project Utility Adjustment Agreement (PUAA) designated by the "Agreement No." indicated above, as amended by previous amendments, if any (the "Original Agreement"), which provides for the Adjustment of certain Utilities owned and/or operated by the Owner (the "Owner Utilities"); and

WHEREAS, the parties are required to utilize this Amendment form in order to modify the Original Agreement to add the Adjustment of Owner Utilities facilities not covered by the Original Agreement; and


**WHEREAS**, the parties desire to amend the Original Agreement to add additional Owner Utility facility(ies), on the terms and conditions hereinafter set forth.

**NOW, THEREFORE**, in consideration of the agreements contained herein, the parties hereto agree as follows:

1. **Amendment**. The Original Agreement is hereby amended as follows:


#### Plans.

(a) The description of the Owner Utilities and the proposed Adjustment of the Owner Utilities in the Original Agreement is hereby amended to add the following Utility facility(ies) ("Additional Owner Utilities") and proposed Adjustment(s) [insert below a



	descrip waterli	otion of the affected facilities (by type, size and location) as well as a brief of the nature of the Adjustment work to be performed (e.g., "adjust 12" one from approximately Highway Station 100+00 to approximately Highway 200+00")]:
(b)		ans, as defined in Paragraph 1 of the Original Agreement, are hereby amended to reto the Plans, specifications and cost estimates attached hereto as Exhibit A.
(c)	upon e and Pa manner Existin docum	ans attached hereto as Exhibit A, along with this Amendment, shall be submitted xecution to TxDOT in accordance with Paragraph 2 of the Original Agreement, ragraph 2 shall apply to this Amendment and the Plans attached hereto in the same r as if this Amendment were the Original Agreement. If the Owner claims an g Utility Property Interest for any of the Additional Owner Utilities, entation with respect to such claim shall be submitted to TxDOT as part of this liment and the attached Plans, in accordance with Paragraph 16(a) of the Original nent.
(d)	Paragraph 4(f) of the Original Agreement is hereby amended to add the follow deadline for the Adjustment of the Additional Owner Utilities [check one (1) box tapplies]:	
		Owner shall complete all of the Utility reconstruction and relocation work, including final testing and acceptance thereof, on or before [Month] [Day], 2015.
		Owner shall complete all of the Utility reconstruction and relocation work, including final testing and acceptance thereof, within calendar days after delivery to Owner of a notice to proceed by DB Contractor;
(e)	with A	rposes of Paragraph 5(b) of the Original Agreement, the Owner's costs associated djustment of the Additional Owner Utilities shall be developed pursuant to the I checked and described below [check only one (1) box]:
		(1) Actual costs accumulated in accordance with a work order accounting procedure prescribed by the applicable Federal or State regulatory body (" <b>Actual Cost</b> ");
		(2) Actual costs accumulated in accordance with an established accounting procedure developed by the Owner and which the Owner uses in its regular operations ("Actual Cost"); or
		(3) The agreed sum of \$\(\frac{\\$}{\}\) (" <b>Agreed Sum</b> "), as supported by the analysis of estimated costs attached hereto as part of \$\(\frac{\Exhibit A}{\}\).
(f)		rposes of Paragraph 6 of the Original Agreement, responsibility for the Agreed Actual Cost, as applicable, of all Adjustment work to be performed pursuant to

this Amendment shall be allocated between the DB Contractor and the Owner as identified in Exhibit A and in accordance with §203.092 of the Texas Transportation Code. An allocation percentage may be determined by application of an eligibility ratio,



if appropriate, as detailed in Exhibit A; provided, however, that any portion of an Agreed Sum or Actual Cost attributable to Betterment shall be allocated 100% to the Owner in accordance with Paragraph 10 of the Original Agreement.


Paragraph 10(b) of the Original Agreement is hereby amended to add the following

(g)	Paragraph 10(b) of the Original Agreement is hereby amended to add the following [Check the <u>one</u> (1) box that applies]:		
		The Adjustment of the Additional Owner Utilities, pursuant to the Plans as amended herein, does not include any Betterment.	
		The Adjustment of the Additional Owner Utilities, pursuant to the Plans as amended herein, includes Betterment to the Additional Owner Utilities by reason of [insert explanation, e.g. "replacing 12" pipe with 24" pipe]:	
		The Owner has provided to the DB Contractor comparative estimates for (i) all costs for work to be performed by the Owner pursuant to this Amendment, including work attributable to the Betterment, and (ii) the cost to perform such work without Betterment, which estimates are hereby approved by the DB Contractor. The estimated amount of the Owner's costs for work under this Agreement which is attributable to Betterment is \$\sum_{}\$, calculated by subtracting (ii) from (i). The percentage of the total cost of the Owner's work hereunder which is attributable to Betterment is \$\sum_{}\%, calculated by subtracting (ii) from (i) which remainder shall be divided by (i).	
(h)	The following shall apply to any Betterment described in Paragraph 1(g) of this Amendment:		
	(i)	If the Owner's costs are developed under procedure (3) described in Paragrap 1(e) of this Amendment, then the Agreed Sum stated in that Paragraph include any credits due to the DB Contractor on account of the identified Betterment, are no further adjustment shall be made on account of same.	
	(ii)	If the Owner's costs are developed under procedure (1) or (2) described in Paragraph 1(e) of this Amendment, the parties agree as follows [check the one (1) appropriate provision]:	
		The estimated cost stated in Paragraph 1(g) of this Amendment is the agreed and final amount due for Betterment under this Amendment. Accordingly, each intermediate invoice submitted for Adjustment(s) of the Additional Owner Utilities pursuant to Paragraph 7(b) of the Original Agreement shall credit the DB Contractor with an appropriate amount of the agreed Betterment amount, proportionate to the percentage of completion reflected in such invoice. The final invoice submitted for Adjustment(s) of the Additional Owner Utilities pursuant to Paragraph 7(a) of the Original Agreement shall reflect the full amount of the agreed Betterment credit. For each invoice described in this paragraph, the credit for Betterment shall be applied before calculating the DB Contractor's share (pursuant to Paragraph 1(e) of this Amendment) of the cost of the Adjustment work. No other adjustment (either up or down) shall be made based on actual Betterment costs.	

- The Owner is responsible for the Actual Cost of the identified Betterment, determined by *multiplying* (a) the Betterment percentage stated in Paragraph 1(g) of this Amendment, by (b) the actual cost of all work performed by the Owner pursuant to this Amendment (including work attributable to the Betterment), as invoiced by the Owner to the DB Contractor. Accordingly, each invoice submitted for Adjustment of the Additional Owner Utilities pursuant to either Paragraph 7(a) or Paragraph 7(b) of the Original Agreement shall credit the DB Contractor with an amount calculated by *multiplying* (x) the Betterment percentage stated in Paragraph 1(g) of this Amendment, by (y) the amount billed on such invoice.
- (i) The determinations and calculations of Betterment described in this Amendment shall exclude right of way acquisition costs. Betterment in connection with ROW acquisition is addressed in Paragraph 16 of the Original Agreement.
- (j) Owner and the DB Contractor agree to refer to this Amendment, designated by the "Amendment No." and "Agreement number" indicated on page 1 above, on all future correspondence regarding the Adjustment work that is the subject of this Amendment and to track separately all costs relating to this Amendment and the Adjustment work described herein.
- (k) [Include any other proposed amendments in compliance with the applicable Law.]


### 2. **General**.

- (a) All capitalized terms used in this Amendment shall have the meanings assigned to them in the Original Agreement, except as otherwise stated herein.
- (b) This Amendment may be executed in any number of counterparts. Each such counterpart hereof shall be deemed to be an original instrument but all such counterparts together shall constitute one (1) and the same instrument.
- (c) Except as amended hereby, the Original Agreement shall remain in full force and effect. In no event shall the responsibility, as between the Owner and the DB Contractor, for the preparation of the Plans and the Adjustment of the Owner Utilities be deemed to be amended hereby.
- (d) This Amendment shall become effective upon the later of (a) the date of signing by the last party (either the Owner or the DB Contractor) signing this Amendment, and (b) the completion of TxDOT's review and approval as indicated by the signature of TxDOT's representative below.



# APPROVED BY:

TEXAS DEPARTMENT OF TRANSPORTATION	OWNER
By:	Ву:
[Printed Name]	[Print Owner Name]
By:	Ву:
Authorized Signature	Duly Authorized Representative
<u>District Engineer (or designee)</u>	[Title] [Company]
Date:	Date:
	DB CONTRACTOR
	By: [Print Name]
	By: Duly Authorized Representative
	[Title] [Company]
	Date:



Toll

Traditional


; and

	County:  ROW CSJ No.:  Const. CSJ No.:  Highway:  Fed. Proj. No.:
PROJECT UTILITY ADJUSTMENT (DB Contractor-Manage	
Agreement No.:U	<u> </u>
<b>THIS AGREEMENT,</b> by and between [DB Contractor], herein and [Utility Owner], hereinafter identified as the "Owner", is as	
WITNESSETH	
WHEREAS, the STATE OF TEXAS, acting by and through the hereinafter identified as "TxDOT", is authorized to design, coprojects as part of the state highway system throughout the State applicable provisions of Chapters 201, 203, 222, 223, 224 and 2 amended; and	onstruct, operate, maintain, and improve te of Texas, all in conformance with the
<b>WHEREAS,</b> TxDOT proposes to construct a project identifie classified as either Interstate, Toll or Traditional (meaning el interest in the land occupied by the facility to be relocated wi limits) as indicated below ( <i>check one</i> (1) box). Reimbursement selected below in conformance with §203.092 of the Transportation	igibility based on existing compensable thin the proposed highway right of way will be authorized by the type of project
Interstate	

**WHEREAS,** pursuant to that certain Design Build Agreement ("DBA") by and between TxDOT and DB Contractor with respect to the Project, DB Contractor has undertaken the obligation to design, construct, finance, operate and maintain the Project and adhere to all requirements in the DBA; and

**WHEREAS,** DB Contractor's duties pursuant to the DBA include causing the relocation, removal or other necessary adjustment of existing Utilities impacted by the Project (collectively, "Adjustment"), subject to the provisions herein; and

WHEREAS, the Project may receive Federal funding, financing and/or credit assistance; and



WHEREAS, DB Contractor has notified the Owner that certain of its facilities and appurtenances (the "Owner Utilities") are in locational conflict with the Project (and/or with the Ultimate Configuration of the Project), and the Owner has requested that DB Contractor undertake the Adjustment of the Owner Utilities as necessary to accommodate the Project (and the Ultimate Configuration) and the Owner agrees that the "Project" will be constructed in accordance with §203.092 of the Texas Transportation Code, as amended, and 23 CFR 645 Subpart A (Utility Relocations, Adjustments and Reimbursement); and

**WHEREAS,** the Owner Utilities and the proposed Adjustment of the Owner Utilities are described as follows [insert below a description of the affected facilities (by type, size and location) as well as a brief description of the nature of the Adjustment work to be performed (e.g., "adjust 12" waterline from approximately Highway Station 100+00 to approximately Highway Station 200+00)]:

; and

1.

WHEREAS, the Owner recognizes that time is of the essence in completing the work contemplated herein; and


**WHEREAS,** DB Contractor and the Owner desire to implement the Adjustment of the Owner Utilities by entering into this Agreement.

#### **AGREEMENT**

**NOW, THEREFORE**, in consideration of these premises and of the mutual covenants and agreements of the parties hereto and other good and valuable consideration, the receipt and sufficiency of which being hereby acknowledged, DB Contractor and the Owner agree as follows:

**Preparation of Plans.** [Check one (1) box that applies:]

	DB Contractor has hired engineering firm(s) acceptable to the Owner to perform al engineering services needed for the preparation of plans, required specifications, and cos estimates, attached hereto as <a href="Exhibit A">Exhibit A</a> (collectively, the "Plans"), for the proposed Adjustment of the Owner Utilities. DB Contractor represents and warrants that the Plans conform to the most recent Utility Accommodation Rules issued by the Texas Department of Transportation ("TxDOT"), as set forth in 43 Texas Administrative Code Part 1, Chapter 21, Subchapter C, et seq. (the "UAR"). By its execution of this Agreement or by the signing of the Plans, the Owner hereby approves and confirms that the Plans are in compliance with the "standards" described in Paragraph 3(a)(4).
	The Owner has provided plans, required specifications and cost estimates, attached hereto as Exhibit A (collectively, the "Plans"), for the proposed Adjustment of the Owner Utilities. The Owner represents and warrants that the Plans conform to the most recent Utility Accommodation Rules issued by the Texas Department of Transportation ("TxDOT"), as set forth in 43 Texas Administrative Code Part 1, Chapter 21, Subchapter C, et seq. (the "UAR"). By its execution of this Agreement, DB Contractor and the Owner hereby approve the Plans. The Owner also has provided to DB Contractor a Utility plan view map illustrating the location of existing and proposed Utility facilities on DB Contractor's right of way map of the Project. With regard to its preparation of the Plans, the Owner represents as follows [check one (1) box that applies]:




The Owner's employees were utilized to prepare the Plans, and the charges therefore do not exceed the Owner's typical costs for such work.
The Owner utilized consulting engineers to prepare the Plans, and the fees for such work are not based upon a percentage of construction costs. Further, such fees encompass only the work necessary to prepare the Plans for Adjustment of the Owner Utilities described herein, and do not include fees for work done or any other project. The fees of the consulting engineers are reasonable and are comparable to the fees typically charged by consulting engineers in the locale of the Project for comparable work for the Owner.

### 2. **Review by TxDOT.** The parties hereto acknowledge and agree as follows:

- (a) Upon execution of this Agreement by DB Contractor and the Owner, DB Contractor will submit this Agreement, together with the attached Plans, to TxDOT for its review and approval as part of a package referred to as a "Utility Assembly". The parties agree to cooperate in good faith to modify this Agreement and/or the Plans, as necessary and mutually acceptable to all parties, to respond to any comments made by TxDOT thereon. Without limiting the generality of the foregoing:
  - (1) The Owner agrees to respond (with comment and/or acceptance) to any modified Plans and/or Agreement prepared by DB Contractor in response to TxDOT comments within **14 Business Days** after receipt of such modifications; and
  - (2) If the Owner originally prepared the Plans, the Owner agrees to modify the Plans in response to TxDOT comments and to submit such modified Plans to DB Contractor for its comment and/or approval (and re-submittal to TxDOT for its comment and/or approval) within **14 Business Days** after receipt of TxDOT's comments.

The Owner's failure to timely respond to any modified Plans submitted by DB Contractor pursuant to this paragraph shall be deemed the Owner's approval of same. If the Owner fails to timely prepare modified Plans which are its responsibility hereunder, then DB Contractor shall have the right to modify the Plans for the Owner's approval as if DB Contractor had originally prepared the Plans. The process set forth in this paragraph will be repeated until the Owner, DB Contractor and TxDOT have all approved this Agreement and the Plans.

(b) The parties hereto acknowledge and agree that TxDOT's review, comments and approval of a Utility Assembly or any component thereof shall constitute TxDOT's approval of the location and manner in which a Utility Assembly will be installed, adjusted, or relocated within the State Highway right of way (the "ROW"), subject to DB Contractor and the Owner's satisfactory performance of the Adjustment work in accordance with the approved Plans. TxDOT has no duty to review Owner Utilities or components for their quality or adequacy to provide the intended Utility service.



### 3. <u>Design and Construction Standards.</u>

- (a) All design and construction performed for the Adjustment work which is the subject of this Agreement shall comply with and conform to the following:
  - (1) All applicable local and State Laws, regulations, decrees, ordinances and policies, including the UAR, the *Utility Manual* issued by TxDOT (to the extent its requirements are mandatory for the Utility Adjustment necessitated by the Project, as communicated to the Owner by DB Contractor or TxDOT), the requirements of the DBA, and the policies of TxDOT;
  - (2) All Federal Laws, regulations, decrees, ordinances and policies applicable to projects receiving Federal funding, financing and/or credit assistance, including without limitation, 23 CFR 645 Subpart A and B; and the Buy America provisions of 23 U.S.C. §313 and 23 CFR 635.410. The Utility Owner shall supply, upon request by DB Contractor or TxDOT, proof of compliance with the aforementioned Laws, rules and regulations prior to the commencement of construction;
  - (3) The terms of all governmental permits or other approvals, as well as any private approvals of third parties necessary for such work;
  - (4) The standard specifications, standards of practice, and construction methods (collectively, "standards") which the Owner customarily applies to Utility facilities comparable to the Owner Utilities that are constructed by the Owner or for the Owner by its contractors at the Owner's expense, which standards are current at the time this Agreement is signed by the Owner, and which the Owner has submitted to DB Contractor in writing; and
  - (5) Owner agrees that all service matters must be placed outside of the State ROW.
- (b) Such design and construction also shall be consistent and compatible with:
  - (1) DB Contractor's current design and construction of the Project;
  - (2) The Ultimate Configuration for the Project; and
  - (3) Any other Utilities being installed in the same vicinity.

The Owner acknowledges receipt of Project plans and Ultimate Configuration documents from DB Contractor as necessary to comply with the foregoing. In case of any inconsistency among any of the standards referenced in this Agreement, the most stringent standard shall apply.

(c) The plans, specifications, and cost estimates contained in <u>Exhibit A</u> shall identify and detail all Utility facilities that the Owner intends to abandon in place rather than remove, including material type, quantity, size, age and condition. No facilities containing hazardous or contaminated materials may be abandoned, but shall be specifically

identified and removed in accordance with the requirements of subparagraph (a). It is understood and agreed that DB Contractor shall not pay for the assessment and remediation or other corrective action relating to soil and ground water contamination caused by the Utility facility prior to the removal.

4. **Responsibility for Costs of Adjustment Work.** With the exception of any Betterment (hereinafter defined), the parties shall allocate the cost of any Adjustment between themselves as identified in Exhibit A and in accordance with \$203.092 of the Texas Transportation Code. An allocation percentage may be determined by application of an eligibility ratio, if appropriate, as detailed in Exhibit A.

#### 5. Construction by DB Contractor.


- (a) The Owner hereby requests that DB Contractor perform the construction necessary to adjust the Owner Utilities and DB Contractor hereby agrees to perform such construction. All construction work hereunder shall be performed in a good and workmanlike manner, and in accordance with the Plans (except as modified pursuant to Paragraph 16).
- (b) DB Contractor shall retain such contractor or contractors as are necessary to adjust the Owner Utilities.
- (c) DB Contractor shall obtain all permits necessary for the construction to be performed by DB Contractor hereunder, and the Owner shall cooperate in that process as needed.

### 6. Reimbursement of Owner's Indirect Costs.

- (a) DB Contractor agrees to reimburse the Owner its share, if applicable, of the Owner's indirect costs (e.g., engineering, inspection, testing, ROW) as identified in <a href="Exhibit A">Exhibit A</a>. When requested by the Owner, monthly progress payments will be made. The monthly payment will not exceed 90% of the estimated indirect work done to date. Once the indirect work is complete, final payment of the eligible indirect costs will be made. Intermediate payments shall not be construed as final payment for any items included in the intermediate payment.
- (b) The Owner's indirect costs associated with Adjustment of the Owner Utilities shall be developed pursuant to the method checked and described below [check only one (1) box]:
   (1) Actual related indirect costs accumulated in accordance with:
  - (i) A work order accounting procedure prescribed by the applicable Federal or State regulatory body, or
    - (ii) Established accounting procedure developed by the Owner and which the Owner uses in its regular operations

(either (i) or (ii) referred to as "Actual Cost"), OR

(2) The agreed sum of \$\square\$ ("Agreed Sum") as supported by the analysis of the Owner's estimated costs attached hereto as part of Exhibit A.




(c) All indirect costs charged to DB Contractor by the Owner shall be reasonable and shall be computed using rates and schedules not exceeding those applicable to similar work performed by or for the Owner at the Owner's expense. DB Contractor's performance of the Adjustment work hereunder and payment of DB Contractor's share of the Owner's costs pursuant to this Agreement, if applicable, shall be full compensation to the Owner for all costs incurred by the Owner in adjusting the Owner Utilities (including without limitation, costs of relinquishing and/or acquiring right of way).

## 7. Advancement of Funds by Owner for Construction Costs.

(a)	estima equip Owne advan constr	Advancement of Owner's share, if any, of estimated costs, <u>Exhibit A</u> shall identify all estimated engineering and construction-related costs, including labor, material equipment and other miscellaneous construction items. <u>Exhibit A</u> shall also identify the Owner's and DB Contractor's respective shares of the estimated costs. The Owner shall advance to DB Contractor its allocated share, if any, of the estimated costs for construction and engineering work to be performed by DB Contractor, in accordance with the following terms:			
		The Adjustment of the Owner's Utilities does not require advancement of funds.			
		The Adjustment of the Owner's Utilities does require advancement of funds and the terms agreed to between DB Contractor and the Owner are listed below.			
	[Inser	t terms of advance funding to be agreed between DB Contractor and Owner]			
		-			
(b)	Adjus	tment Based on Actual Costs or Agreed Sum			
	[Chec	k the $\underline{one}(1)$ appropriate provision, if advancement of funds is required]:			
		The Owner is responsible for its share of DB Contractor's actual cost for the Adjustment, including the identified Betterment. Accordingly, upon completion of all Adjustment work to be performed by both parties pursuant to this Agreement, (i) the Owner shall pay to DB Contractor the amount, if any, by which the actual cost of the Betterment (as determined in Paragraph 9(b)) plus the actual cost of Owner's share of the Adjustment (based on the allocation set forth in Exhibit A) exceeds the estimated cost advanced by the Owner, or (ii) DB Contractor shall refund to the Owner the amount, if any, by which such advance exceeds such actual cost, as applicable.			
		The Agreed Sum is the agreed and final amount due for the Adjustment, including any Betterment, under this Agreement. Accordingly, no adjustment (either up or down) of such amount shall be made based on actual costs.			

8. <u>Invoices.</u> On invoices prepared by either the Owner or DB Contractor, all costs developed using the "Actual Cost" method described in Paragraph 6(b)(1) shall be itemized in a format allowing for comparisons to the approved estimates, including listing each of the services performed, the



amount of time spent and the date on which the service was performed. The original and three (3) copies of each invoice, together with (i) such supporting information to substantiate all invoices as reasonably requested, and (ii) such waivers and releases of liens as the other party may reasonably require, shall be submitted to the other party at the address for notices stated in Paragraph 21, unless otherwise directed pursuant to Paragraph 22.

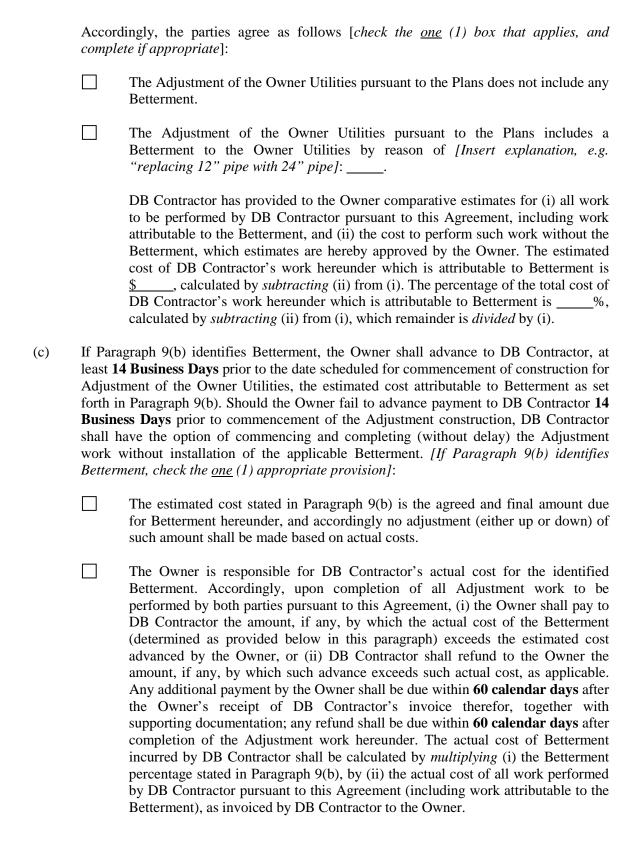
The Owner and DB Contractor shall make commercially reasonable efforts to submit final invoices no later than 120 days after completion of work. The Owner and DB Contractor hereby acknowledge and agree that any costs submitted to the other party within 12 months following completion of all Adjustment work to be performed by the parties pursuant to this Agreement shall be deemed to have been abandoned and waived.

#### 9. **Betterment and Salvage.**

- (a) For purposes of this Agreement, the term "Betterment" means any upgrading of an Owner Utility being adjusted that is not attributable to the construction of the Project and is made solely for the benefit of and at the election of the Owner, including but not limited to an increase in the capacity, capability, efficiency or function of the adjusted Utility over that provided by the existing Utility or an expansion of the existing Utility; *provided, however*, that the following are not considered Betterments:
  - (1) Any upgrading which is required for accommodation of the Project;
  - (2) Replacement devices or materials that are of equivalent standards although not identical;
  - (3) Replacement of devices or materials no longer regularly manufactured with the next highest grade or size;
  - (4) Any upgrading required by applicable Laws, regulations or ordinances;
  - (5) Replacement devices or materials which are used for reasons of economy (e.g., non-stocked items that may be uneconomical to purchase); or
  - (6) Any upgrading required by the Owner's written "standards" meeting the requirements of Paragraph 3(a)(4) and deemed to be of direct benefit to the Project.

[Include the following for fiber optic Owner Utilities only:] Extension of an adjustment to the nearest splice boxes shall not be considered a Betterment if required by the Owner in order to maintain its written telephony standards.


(b) It is understood and agreed that DB Contractor shall not pay for any Betterments and that the Owner shall be solely responsible therefor. No Betterment may be performed hereunder which is incompatible with the Project or the Ultimate Configuration or which cannot be performed within the other constraints of applicable Law, any applicable governmental approvals, including without limitation the scheduling requirements thereunder.



- (d) If Paragraph 9(b) identifies Betterment, the amount allocable to Betterment in the Owner's indirect costs shall be determined by applying the percentage of the Betterment calculated in Paragraph 9(b) to the Owner's indirect costs. The Owner's invoice to DB Contractor for DB Contractor's share of the Owner's indirect costs, shall credit DB Contractor with any Betterment amount determined pursuant to this Paragraph 9(d).
- (e) For any Adjustment from which the Owner recovers any materials and/or parts and retains or sells the same, after application of any applicable Betterment credit, the Owner's invoice to DB Contractor for its costs shall credit DB Contractor with the salvage value for such materials and/or parts.
- (f) The determinations and calculations of Betterment described in this Paragraph 9 shall exclude right of way acquisition costs. Betterment in connection with right of way acquisition is addressed in Paragraph 15.
- 10. <u>Management of the Adjustment Work.</u> DB Contractor will provide project management during the Adjustment of the Owner Utilities.
- 11. <u>Utility Investigations.</u> At DB Contractor's request, the Owner shall assist DB Contractor in locating any Utilities (including appurtenances) which are owned and/or operated by the Owner and may be impacted by the Project. Without limiting the generality of the foregoing, in order to help assure that neither the adjusted Owner Utilities nor existing, unadjusted Utilities owned or operated by the Utility Owner are damaged during construction of the Project, the Owner shall mark in the field the location of all such Utilities horizontally on the ground in advance of Project construction in the immediate area of such Utilities.

### 12. Inspection and Acceptance by the Owner.

- (a) Throughout the Adjustment construction hereunder, the Owner shall provide adequate inspectors for such construction. The work shall be inspected by the Owner's inspector(s) at least once each working day, and more often if such inspections are deemed necessary by Owner. Further, upon request by DB Contractor or its Subcontractors, the Owner shall furnish an inspector at any reasonable time in which construction is underway pursuant to this Agreement, including occasions when construction is underway in excess of the usual 40 hour work week and at such other times as reasonably required. The Owner agrees to promptly notify DB Contractor of any concerns resulting from any such inspection.
- (b) The Owner shall perform a final inspection of the adjusted Owner Utilities, including conducting any tests as are necessary or appropriate, within **five** (5) **Business Days** after completion of construction hereunder. The Owner shall accept such construction if it is consistent with the performance standards described in Paragraph 3, by giving written notice of such acceptance to DB Contractor within said **five** (5) **day** period. If the Owner does not accept the construction, then the Owner shall, not later than the expiration of said **five** (5) **day** period, notify DB Contractor in writing of its grounds for non-acceptance and suggestions for correcting the problem, and if the suggested corrections are justified, DB Contractor will comply. The Owner shall re-inspect any revised construction (and retest if appropriate) and give notice of acceptance, no later than **five** (5) **Business Days** after completion of corrective work. The Owner's failure to inspect




and to give any required notice of acceptance or non-acceptance within the specified time period shall be deemed accepted.

- (c) From and after the Owner's acceptance (or deemed acceptance) of an adjusted Owner Utility, the Owner agrees to accept ownership of, and full operation and maintenance responsibility for, such Owner Utility.
- 13. <u>Design Changes.</u> DB Contractor will be responsible for additional Adjustment design and construction costs necessitated by design changes to the Project, upon the terms specified herein.
- 14. <u>Field Modifications.</u> DB Contractor shall provide the Owner with documentation of any field modifications, including Utility Adjustment Field Modifications as well as minor changes described in Paragraph 16(b), occurring in the Adjustment of the Owner Utilities.

### 15. **Real Property Interests.**

- (a) The Owner has provided, or upon execution of this Agreement shall promptly provide to DB Contractor, documentation acceptable to TxDOT indicating any right, title or interest in real property claimed by the Owner with respect to the Owner Utilities in their existing location(s). Such claims are subject to TxDOT's approval as part of its review of DB Contractor Utility Assembly as described in Paragraph 2. Claims approved by TxDOT as to rights or interests are referred to herein as "Existing Utility Property Interests".
- (b) If acquisition of any new easement or other interest in real property ("Replacement Utility Property Interest") is necessary for the Adjustment of any Owner Utilities, then the Owner shall be responsible for undertaking such acquisition. The Owner shall implement each acquisition hereunder expeditiously so that related Adjustment construction can proceed in accordance with DB Contractor's Project schedules. DB Contractor shall be responsible for its share (as specified in Paragraph 4) of the actual and reasonable acquisition costs of any such Replacement Utility Property Interest (including without limitation the Owner's reasonable overhead charges and reasonable legal costs as well as compensation paid to the landowner), excluding any costs attributable to Betterment as described in Paragraph 15(c), and subject to the provisions of Paragraph 15(e); provided, however, that all acquisition costs shall be subject to DB Contractor's prior written approval. Eligible acquisition costs shall be segregated from other costs on the Owner's estimates and invoices. Any such Replacement Utility Property Interest shall have a written valuation and shall be acquired in accordance with applicable Law.
- (c) DB Contractor shall pay its share only for a replacement in kind of an Existing Utility Property Interest (e.g., in width and type), unless a Replacement Utility Property Interest exceeding such standard:
  - (1) Is required in order to accommodate the Project or by compliance with applicable Law; or
  - (2) Is called for by DB Contractor in the interest of overall Project economy.

Any Replacement Utility Property Interest which is not DB Contractor's responsibility pursuant to the preceding sentence shall be considered Betterment to the extent that it




upgrades the Existing Utility Property Interest which it replaces, or in its entirety if the related Owner Utility was not installed pursuant to an Existing Utility Property Interest. Betterment costs shall be solely the Owner's responsibility.

- (d) For each Existing Utility Property Interest located within the Project right of way, upon completion of the related Adjustment work and its acceptance by the Owner, the Owner agrees to execute a quitclaim deed or other appropriate documentation relinquishing such Existing Utility Property Interest to TxDOT, unless the affected Owner Utility is remaining in its original location or is being reinstalled in a new location within the area subject to such Existing Utility Property Interest. If the Owner's facilities are remaining within the existing property interest, a Utility Joint Use Acknowledgement will be required. All quitclaim deeds or other relinquishment documents shall be subject to TxDOT's approval as part of its review of the Utility Assembly as described in Paragraph 2. For each such Existing Utility Property Interest relinquished by the Owner, DB Contractor shall do one (1) of the following to compensate the Owner for such Existing Utility Property Interest, as appropriate:
  - (1) If the Owner acquires a Replacement Utility Property Interest for the affected Owner Utility, DB Contractor shall reimburse the Owner for DB Contractor's share of the Owner's actual and reasonable acquisition costs in accordance with Paragraph 15(b), subject to Paragraph 15(c); or
  - (2) If the Owner does not acquire a Replacement Utility Property Interest for the affected Owner Utility, DB Contractor shall compensate the Owner for DB Contractor's share of the market value of such relinquished Existing Utility Property Interest, as mutually agreed between the Owner and DB Contractor and supported by a written valuation.

The compensation, if any, provided to the Owner pursuant to either subparagraph (i) or (ii) above shall constitute complete compensation to the Owner for the relinquished Existing Utility Property Interest and any Replacement Utility Property Interest, and not further compensation shall be due to the Owner from DB Contractor or TxDOT on account of such Existing Utility Property Interest or Replacement Utility Property Interest.

- (e) All Utility Joint Use Acknowledgments (UJUA) or Utility Installation Requests, Form 1082 shall be subject to TxDOT approval as part of its review of the Utility Assembly as described in Paragraph 2. A Utility Joint Use Acknowledgment is required where an Existing Utility Property Interest exists and the existing or proposed Utility will remain or be adjusted within the boundaries of the Existing Utility Property Interest. All other accommodations not located on Existing Utility Property Interests will require a Utility Installation Request, Form 1082.
- 16. <u>Amendments and Modifications</u>. This Agreement may be amended or modified only by a written instrument executed by the parties hereto, in accordance with Paragraph 16(a) or Paragraph 16(b) below:
  - (a) Except as otherwise provided in Paragraph 16(b), any amendment or modification to this Agreement or the Plans attached hereto shall be implemented by a Utility Adjustment



Agreement Amendment ("UAAA") in the form of <u>Exhibit B</u> hereto (DB-ROW-U-UAAA-DM). The UAAA form can be used for a new scope of work with concurrence of DB Contractor and TxDOT as long as the design and construction responsibilities have not changed. Each UAAA is subject to the review and approval of TxDOT, prior to its becoming effective for any purpose and prior to any work being initiated thereunder. The Owner agrees to keep and track costs for each UAAA separately from other work being performed.

- (b) For purposes of this Paragraph 16(b), "Utility Adjustment Field Modification" shall mean any horizontal or vertical design change from the Plans included in a Utility Assembly previously approved by TxDOT, due either to design of the Project or to conditions not accurately reflected in the approved Utility Assembly (e.g., shifting the alignment of an 8 inch water line to miss a modified or new roadway drainage structure). A Utility Adjustment Field Modification agreed upon by DB Contractor and the Owner does not require a UAAA, provided that the modified Plans have been submitted to TxDOT for its review and comment. A minor change (e.g., an additional water valve, an added Utility marker at a ROW line, a change in vertical bend, etc.) will not be considered a Utility Adjustment Field Modification and will not require a UAAA, but shall be shown in the documentation required pursuant to Paragraph 14.
- (c) This Agreement does not alter and shall not be construed in any way to alter the obligations, responsibilities, benefits, rights, remedies, and claims between DB Contractor and TxDOT to design and construct the Project, including the Adjustment.
- 17. **Entire Agreement.** This Agreement embodies the entire agreement between the parties and there are no oral or written agreements between the parties or any representations made which are not expressly set forth herein.
- 18. Assignment; Binding Effect; TxDOT as Third-Party Beneficiary. Neither the Owner nor DB Contractor may assign any of its rights or delegate any of its duties under this Agreement without the prior written consent of the other party and of TxDOT, which consent may not be unreasonably withheld or delayed; *provided*, *however*, that DB Contractor may assign any of its rights and/or delegate any of its duties to TxDOT or to any other entity engaged by TxDOT to fulfill DB Contractor's obligations, at any time without the prior consent of the Owner.

This Agreement shall bind the Owner, DB Contractor and their successors and permitted assigns, and nothing in this Agreement nor in any approval subsequently provided by any party hereto shall be construed as giving any benefits, rights, remedies, or claims to any other person, firm, corporation or other entity, including, without limitation, any contractor or other party retained for the Adjustment work or the public in general; *provided, however*, that the Owner and DB Contractor agree that although TxDOT is not a party to this Agreement, TxDOT is intended to be a third-party beneficiary to this Agreement.

### 19. **Breach by the Parties.**

(a) If the Owner claims that DB Contractor has breached any of its obligations under this Agreement, the Owner will notify DB Contractor and TxDOT in writing of such breach, and DB Contractor shall have **30 days** following receipt of such notice in which to cure such breach, before the Owner may invoke any remedies which may be available to it as a result of such breach; *provided, however*, that both during and after such period TxDOT

shall have the right, but not the obligation, to cure any breach by DB Contractor. Without limiting the generality of the foregoing:

- (1) TxDOT shall have no liability to the Owner for any act or omission committed by DB Contractor in connection with this Agreement, including without limitation any claimed defect in any design or construction work supplied by DB Contractor or by its Subcontractors; and
- (2) In no event shall TxDOT be responsible for any repairs or maintenance to the Owner Utilities adjusted pursuant to this Agreement.
- (b) If DB Contractor claims that the Owner has breached any of its obligations under this Agreement, DB Contractor will notify the Owner and TxDOT in writing of such breach, and the Owner shall have **30 days** following receipt of such notice in which to cure such breach, before DB Contractor may invoke any remedies which may be available to it as a result of such breach.
- 20. **Traffic Control.** DB Contractor shall provide traffic control or shall reimburse the Owner for DB Contractor's share (if any, as specified in Paragraph 4) of the costs for traffic control made necessary by the Adjustment work performed by either DB Contractor or the Owner pursuant to this Agreement, in compliance with the requirements of the Texas *Manual on Uniform Traffic Control Devices*. Betterment percentages calculated in Paragraph 9 shall also apply to traffic control costs.
- 21. <u>Notices.</u> Except as otherwise expressly provided in this Agreement, all notices or communications pursuant to this Agreement shall be sent or delivered to the following:

Owner: Address Line #1 Address Line #2 City, State Zip Phone: ( ) Fax: ( ) DB Contractor: Address Line #1 Address Line #2 City, State Zip Phone: ( ) Fax: ( )


A party sending notice of default of this Agreement to another party shall also send a copy of such notice to TxDOT at the following address:

TxDOT: Texas Department of Transportation

Attention: Strategic Projects Division – ROW Office

125 E 11<sup>th</sup> Street

Austin, TX 78701-2483




Any notice or demand required herein shall be given (a) personally, (b) by certified or registered mail, postage prepaid, return receipt requested, or (c) by reliable messenger or overnight courier to the appropriate address set forth above. Any notice served personally shall be deemed delivered upon receipt, and any notice served by certified or registered mail or by reliable messenger or overnight courier shall be deemed delivered on the date of receipt as shown on the addressee's registry or certification of receipt or on the date receipt is refused as shown on the records or manifest of the U.S. Postal Service or such courier. Any party may designate any other address for this purpose by written notice to all other parties; TxDOT may designate another address by written notice to all parties.

- 22. <u>Approvals</u>. Any acceptance, approval, or any other like action (collectively "Approval") required or permitted to be given by DB Contractor, the Owner or TxDOT pursuant to this Agreement:
  - (a) Must be in writing to be effective (except if deemed granted pursuant hereto);
  - (b) Shall not be unreasonably withheld or delayed; and if Approval is withheld, such withholding shall be in writing and shall state with specificity the reason for withholding such Approval, and every effort shall be made to identify with as much detail as possible what changes are required for Approval; and
  - (c) Except for approvals by TxDOT, and except as may be specifically provided otherwise in this Agreement, shall be deemed granted if no response is provided to the party requesting an Approval within the time period prescribed by this Agreement (or if no time period is prescribed, then **14 calendar days**), commencing upon actual receipt by the party from which an Approval is requested or required, of a request for Approval from the requesting party. All requests for Approval shall be sent out by the requesting party to the other party in accordance with Paragraph 21.


#### 23. **Time.**

- (a) Time is of the essence in the performance of this Agreement.
- (b) All references to "days" herein shall be construed to refer to calendar days, unless otherwise stated.
- (c) No party shall be liable to another party for any delay in performance under this Agreement from any cause beyond its control and without its fault or negligence ("Force Majeure"), such as acts of God, acts of civil or military authority, fire, earthquake, strike, unusually severe weather, floods or power blackouts.
- 24. <u>Continuing Performance</u>. In the event of a dispute, the Owner and DB Contractor agree to continue their respective performance hereunder to the extent feasible in light of the dispute, including paying billings, and such continuation of efforts and payment of billings shall not be construed as a waiver of any legal right.
- 25. **Equitable Relief.** DB Contractor and the Owner acknowledge and agree that delays in Adjustment of the Owner Utilities will impact the public convenience, safety and welfare, and that (without limiting the parties' remedies hereunder) monetary damages would be inadequate to




compensate for delays in the construction of the Project. Consequently, the parties hereto (and TxDOT as well, as a third-party beneficiary) shall be entitled to specific performance or other equitable relief in the event of any breach of this Agreement which threatens to delay construction of the Project; *provided*, *however*, that the fact that specific performance or other equitable relief may be granted shall not prejudice any claims for payment or otherwise related to performance of the Adjustment work hereunder.

- Authority. The Owner and DB Contractor each represent and warrant to the other party that the warranting party possesses the legal authority to enter into this Agreement and that it has taken all actions necessary to exercise that authority and to lawfully authorize its undersigned signatory to execute this Agreement and to bind such party to its terms. Each person executing this Agreement on behalf of a party warrants that he or she is duly authorized to enter into this Agreement on behalf of such party and to bind it to the terms hereof.
- 27. <u>Cooperation</u>. The parties acknowledge that the timely completion of the Project will be influenced by the ability of the Owner (and its contractors) and DB Contractor to coordinate their activities, communicate with each other, and respond promptly to reasonable requests. Subject to the terms and conditions of this Agreement, the Owner and DB Contractor agree to take all steps reasonably required to coordinate their respective duties hereunder in a manner consistent with DB Contractor's current and future construction schedules for the Project.
- 28. <u>Termination</u>. If the Project is canceled or modified so as to eliminate the necessity of the Adjustment work described herein, then DB Contractor shall notify the Owner in writing and DB Contractor reserves the right to thereupon terminate this Agreement. Upon such termination, the parties shall negotiate in good faith an amendment that shall provide mutually acceptable terms and conditions for handling the respective rights and liabilities of the parties relating to such termination.
- 29. **Nondiscrimination.** Each party hereto agrees, with respect to the work performed by such party pursuant to this Agreement that such party shall not discriminate on the grounds of race, color, sex, national origin or disability in the selection and/or retention of contractors and consultants, including procurement of materials and leases of equipment.
- 30. Applicable Law, Jurisdiction and Venue. This Agreement shall be governed by the Laws of the State of Texas, without regard to the Conflict of Laws principles thereof. Venue for any action brought to enforce this Agreement or relating to the relationship between any of the parties shall be the District Court of \_\_\_\_\_ County, Texas [or the United States District Court for the Western District of Texas (Austin)].
- 31. **Relationship of the Parties.** This Agreement does not in any way, and shall not be construed to, create a principal/agent or joint venture relationship between the parties hereto and under no circumstances shall the Owner or DB Contractor be considered as or represent itself to be an agent of the other.
- 32. <u>Waiver of Consequential Damages.</u> No party hereto shall be liable to any other party to this Agreement, whether in contract, tort, equity, or otherwise (including negligence, warranty, indemnity, strict liability, or otherwise) for any punitive, exemplary, special, indirect, incidental,




or consequential damages, including, without limitation, loss of profits or revenues, loss of use, claims of customers, or loss of business opportunity.

- 33. <u>Captions.</u> The captions and headings of the various paragraphs of this Agreement are for convenience and identification only, and shall not be deemed to limit or define the content of their respective paragraphs.
- 34. <u>Counterparts.</u> This Agreement may be executed in any number of counterparts. Each such counterpart hereof shall be deemed to be an original instrument but all such counterparts together shall constitute one (1) and the same instrument.
- 35. **Effective Date.** This Agreement shall become effective upon the later of (a) the date of signing by the last party (either the Owner or DB Contractor) signing this Agreement, and (b) the date of TxDOT's approval as indicated by the signature of TxDOT's representative below.



## APPROVED BY:

TEXAS DEPARTMENT OF TRANSPORTATION	OWNER
By:[Printed Name]	By: [Print Owner Name]
By:Authorized Signature	By:
<u>District Engineer (or designee)</u>	[Title] [Company]
Date:	Date:
	DB CONTRACTOR
	By: [Print Name]
	By:
	[Title] [Company]
	Date:




	County:  ROW CSJ No.:  Const. CSJ No.:  Highway:  Fed. Proj. No.:  Limits:  to			
PROJECT UTILITY ADJUSTMENT (Owner-Managed)	ΓAGREEMENT			
Agreement No.:U				
THIS AGREEMENT, by and between <u>DB Contractor</u> , hereinafter identified as the " <b>DB Contractor</b> " and [ <u>Utility Owner</u> ], hereinafter identified as the " <b>Owner</b> ", is as follows:				
WITNESSETH				
WHEREAS, the STATE OF TEXAS, acting by and through hereinafter identified as "TxDOT", is authorized to design, c projects as part of the state highway system throughout the Stapplicable provisions of Chapters 201, 203, 222, 223, 224 and amended; and	construct, operate, maintain, and improve ate of Texas, all in conformance with the			
WHEREAS, TxDOT proposes to construct a project identified classified as either Interstate, Toll or Traditional (meaning e interest in the land occupied by the facility to be relocated w limits) as indicated below ( <i>check one</i> (1) box). Reimbursement selected below in conformance with Transportation Code 203.09	ligibility based on existing compensable ithin the proposed highway right of way will be authorized by the type of project			
Interstate				
Toll				
Traditional				
and				

WHEREAS, pursuant to that certain Design Build Agreement ("DBA") by and between TxDOT and the DB Contractor with respect to the Project, the DB Contractor has undertaken the obligation to design, construct, finance, operate and maintain the Project and adhere to all requirements in the DBA; and

WHEREAS, the DB Contractor's duties pursuant to the DBA include causing the relocation, removal, or other necessary adjustment of existing Utilities impacted by the Project (collectively, "Adjustment"), subject to the provisions herein; and

WHEREAS, the Project may receive Federal funding, financing and/or credit assistance; and

**WHEREAS**, the DB Contractor has notified the Owner that certain of its facilities and appurtenances (the "Owner Utilities") are in locational conflict with the Project (and/or the Ultimate Configuration of the



Project), and the Owner has decided to undertake the Adjustment of the Owner Utilities and agrees that the "Project" will be constructed in accordance with §203.092 of the Texas Transportation Code, as amended, and 23 CFR 645 Subpart A (Utility Relocations, Adjustments and Reimbursement); and

**WHEREAS**, the Owner Utilities and the proposed Adjustment of the Owner Utilities are described as follows [insert below a description of the affected facilities (by type, size and location) as well as a brief description of the nature of the Adjustment work to be performed (e.g., "adjust 12" waterline from approximately Highway Station 100+00 to approximately Highway Station 200+00")]:

•	2110
•	anc


**WHEREAS**, the Owner recognizes that time is of the essence in completing the work contemplated herein; and

**WHEREAS**, the DB Contractor and the Owner desire to implement the Adjustment of the Owner Utilities by entering into this Agreement.

#### **AGREEMENT**

**NOW, THEREFORE**, in consideration of these premises and of the mutual covenants and agreements of the parties hereto and other good and valuable consideration, the receipt and sufficiency of which being hereby acknowledged, the DB Contractor and the Owner agree as follows:

1.	<b>Prepa</b>	aration of Plans. [Check one (1) box that applies:]
		The DB Contractor has hired engineering firm(s) acceptable to the Owner to perform all engineering services needed for the preparation of plans, required specifications, and cost estimates, attached hereto as <a href="Exhibit A">Exhibit A</a> (collectively, the "Plans"), for the proposed Adjustment of the Owner Utilities. The DB Contractor represents and warrants that the Plans conform to the most recent Utility Accommodation Rules issued by the Texas Department of Transportation ("TxDOT"), set forth in 43 Texas Administrative Code, Part 1, Chapter 21, Subchapter C, et seq. (the "UAR"). By its execution of this Agreement or by the signing of the Plans, the Owner hereby approves and confirms that the Plans are in compliance with the "standards" described in Paragraph 3(a)(4).
		The Owner has provided plans, required specifications and cost estimates, attached hereto as Exhibit A (collectively, the "Plans"), for the proposed Adjustment of the Owner Utilities. The Owner represents and warrants that the Plans conform to the Utility Accommodation Rules issued by the Texas Department of Transportation ("TxDOT"), as set forth in 43 Texas Administrative Code Part 1, Chapter 21, Subchapter C, et seq. (the "UAR"). By its execution of this Agreement, the DB Contractor and the Owner hereby approve the Plans. The Owner also has provided to the DB Contractor a Utility plan view map illustrating the location of existing and proposed Utility facilities on the DB Contractor's right of way map of the Project. With regard to its preparation of the Plans, the Owner represents as follows [check one (1) box that applies]:



The Owner's employees were utilized to prepare the Plans, and the charges therefore do not exceed the Owner's typical costs for such work.
The Owner utilized consulting engineers to prepare the Plans, and the fees for such work are not based upon a percentage of construction costs. Further, such fees encompass only the work necessary to prepare the Plans for Adjustment of the Owner Utilities described herein, and do not include fees for work done or any other project. The fees of the consulting engineers are reasonable and are comparable to the fees typically charged by consulting engineers in the locale of the Project for comparable work for the Owner.

- 2. **Review by TxDOT**. The parties hereto acknowledge and agree as follows:
  - (a) Upon execution of this Agreement by the DB Contractor and the Owner, the DB Contractor will submit this Agreement, together with the attached Plans, to TxDOT for its review and approval as part of a package referred to as a "Utility Assembly". The parties agree to cooperate in good faith to modify this Agreement and/or the Plans, as necessary and mutually acceptable to all parties, to respond to any comments made by TxDOT thereon. Without limiting the generality of the foregoing:
    - (1) The Owner agrees to respond (with comment and/or acceptance) to any modified Plans and/or Agreement prepared by the DB Contractor in response to TxDOT comments within **14 business days** after receipt of such modifications; and
    - (2) If the Owner originally prepared the Plans, the Owner agrees to modify the Plans in response to TxDOT comments and to submit such modified Plans to the DB Contractor for its comment and/or approval (and resubmit to TxDOT for its comment and/or approval) within **14 business days** after receipt of TxDOT's comments.

The Owner's failure to timely respond to any modified Plans submitted by the DB Contractor pursuant to this paragraph shall be deemed the Owner's approval of same. If the Owner fails to timely prepare modified Plans which are its responsibility hereunder, then the DB Contractor shall have the right to modify the Plans for the Owner's approval as if the DB Contractor had originally prepared the Plans. The DB Contractor shall be responsible for providing Plans to and obtaining comments on and approval of the Plans from the DB Contractor. The process set forth in this paragraph will be repeated until the Owner, the DB Contractor and TxDOT have all approved this Agreement and the Plans.


(b) The parties hereto acknowledge and agree that TxDOT's review, comments, and/or approval of a Utility Assembly or any component thereof shall constitute TxDOT's approval of the location and manner in which a Utility Assembly will be installed, adjusted, or relocated within the State Highway right of way (the "ROW"), subject to the DB Contractor and Owner's satisfactory performance of the Adjustment work in accordance with the approved Plans. TxDOT has no duty to review Owner facilities or components for their quality or adequacy to provide the intended Utility service.

### 3. <u>Design and Construction Standards</u>.

- (a) All design and construction performed for the Adjustment work which is the subject of this Agreement shall comply with and conform to the following:
  - (1) All applicable local and State Laws, regulations, decrees, ordinances and policies, including the UAR, the Utility Manual issued by TxDOT (to the extent its requirements are mandatory for the Utility Adjustment necessitated by the Project, communicated to the Owner by the DB Contractor or TxDOT), the requirements of the DBA, and the policies of TxDOT;
  - (2) All Federal Laws, regulations, decrees, ordinances and policies applicable to projects receiving Federal funding, financing and/or credit assistance, including without limitation 23 CFR 645 Subparts A and B and the Buy America provisions of 23 U.S.C § 313 and 23 CFR 635.410. The Utility Owner shall supply, upon request by the DB Contractor or TxDOT, proof of compliance with the aforementioned Laws, rules and regulations prior to the commencement of construction;
  - (3) The terms of all governmental permits or other approvals, as well as any private approvals of third parties necessary for such work;
  - (4) The standard specifications, standards of practice, and construction methods (collectively, "standards") which the Owner customarily applies to facilities comparable to the Owner Utilities that are constructed by the Owner or for the Owner by its contractors at the Owner's expense, which standards are current at the time this Agreement is signed by the Owner, and which the Owner has submitted to the DB Contractor in writing; and
  - (5) Owner agrees that all service meters must be placed outside of the State ROW.
- (b) Such design and construction also shall be consistent and compatible with:
  - (1) The DB Contractor's current design and construction of the Project;
  - (2) The Ultimate Configuration for the Project; and
  - (3) Any other utilities being installed in the same vicinity.

The Owner acknowledges receipt from the DB Contractor of Project plans and Ultimate Configuration documents as necessary to comply with the foregoing. In case of any inconsistency among any of the standards referenced in this Agreement, the most stringent standard shall apply.

(c) The plans, specifications, and cost estimates contained in Exhibit A shall identify and detail all Utility facilities that the Owner intends to abandon in place rather than remove, including material type, quantity, size, age, and condition. No facilities containing hazardous or contaminated materials may be abandoned, but shall be specifically identified and removed in accordance with the requirements of subparagraph (a). It is understood and agreed that the DB Contractor shall not pay for the assessment and



remediation or other corrective action relating to soil and ground water contamination caused by the utility facility prior to the removal.

## 4. <u>Construction by the Owner; Scheduling.</u>

- (a) The Owner hereby agrees to perform the construction necessary to adjust the Owner Utilities. All construction work hereunder shall be performed in a good and workmanlike manner, and in accordance with the Plans (except as modified pursuant to Paragraph 17). The Owner agrees that during the Adjustment of the Owner Utilities, the Owner and its contractors will coordinate their work with the DB Contractor so as not to interfere with the performance of work on the Project by the DB Contractor or by any other party. "Interfere" means any action or inaction that interrupts, interferes, delays or damages Project work.
- (b) The Owner may utilize its own employees or may retain such contractor or contractors as are necessary to adjust the Owner Utilities, through the procedures set forth in Form "Statement Covering Contract Work" attached hereto as <a href="Exhibit C">Exhibit C</a>. If the Owner utilizes its own employees for the Construction work portion of the Adjustment of Owner Utilities, this form is not required.
- (c) The Owner shall obtain all permits necessary for the construction to be performed by the Owner hereunder, and the DB Contractor shall cooperate in that process as needed. The Owner shall submit a traffic control plan to the DB Contractor as required for Adjustment work to be performed on existing road rights of way.
- (d) The Owner shall commence its construction for Adjustment of each Owner Utility hereunder promptly after (i) receiving written notice to proceed therewith from the DB Contractor, and (ii) any Project right of way necessary for such Adjustment has been acquired either by DB Contractor (for adjusted facilities to be located within the Project right of way) or by the Owner (for adjusted facilities to be located outside of the Project right of way), or a right-of-entry permitting Owner's construction has been obtained from the landowner by the DB Contractor or by the Owner with the DB Contractor's prior approval. The Owner shall notify the DB Contractor at least 72 hours prior to commencing construction for the Adjustment of each Owner Utility hereunder.
- (e) The Owner shall expeditiously stake the survey of the proposed locations of the Owner Utilities being adjusted, on the basis of the final approved Plans. The DB Contractor shall verify that the Owner's Utilities, whether moving to a new location or remaining in place, clear the planned construction of the Project as staked in the field as well as the Ultimate Configuration.

(f)	The Owner shall complete all of the Utility reconstruction and relocation work, including final testing and acceptance thereof [check one (1) box that applies]:						
		On or before [Month] [Day], 20[15].					
		A duration not to exceed calendar days upon notice to proceed by the DB Contractor.					

(g) The amount of reimbursement due to the Owner pursuant to this Agreement for the affected Adjustment(s) shall be reduced by 10% for each 30-day period (and by a pro rata amount of said 10% for any portion of a 30-day period) by which the final completion and acceptance date for the affected Adjustment(s) exceeds the applicable deadline. The provisions of this Paragraph 4(g) shall not limit any other remedy available to the DB Contractor at Law or in equity as a result of the Owner's failure to meet any deadline hereunder.

The above reduction applies except to the extent due to:

- (1) Force Majeure as described in Paragraph 24(c);
- (2) Any act or omission of the DB Contractor, if the Owner fails to meet any deadline established pursuant to Paragraph 4(f); or
- (3) If the DB Contractor and/or TxDOT determine, in their sole discretion, that a delay in the relocation work is the result of circumstances beyond the control of the Owner or Owner's contractor and the DB Contractor will not reduce the reimbursement.

### 5. <u>Costs of the Work</u>.

(3)

- (a) The Owner's costs for Adjustment of each Owner Utility shall be derived from:
  - (1) The accumulated total of costs incurred by the Owner for design and construction of such Adjustment, *plus*
  - (2) The Owner's other related costs to the extent permitted pursuant to Paragraph 5(b) (including without limitation the eligible engineering costs incurred by the Owner for design prior to execution of this Agreement), *plus*
  - (3) The Owner's right of way acquisition costs, if any, which are reimbursable pursuant to Paragraph 16.

(b)	The Owner's costs associated with Adjustment of the Owner Utilities shall be developed pursuant to the method checked and described below [check only one (1) box]:					
		(1) Actual costs accumulated in accordance with a work order accounting procedure prescribed by the applicable Federal or State regulatory body ("Actual Cost");				
		(2) Actual costs accumulated in accordance with an established accounting procedure developed by the Owner and which the Owner uses in its regular operations ("Actual Cost"); or				

analysis of estimated costs attached hereto as part of Exhibit A.

The agreed sum of \$\_\_\_\_ ("Agreed Sum"), as supported by the

- 6. Responsibility for Costs of Adjustment Work. The Agreed Sum or Actual Cost, as applicable, of all work to be performed pursuant to this Agreement shall be allocated between the DB Contractor and the Owner as identified in Exhibit A and in accordance with § 203.092 of the Texas Transportation Code. An allocation percentage may be determined by application of an eligibility ratio, if appropriate, as detailed in Exhibit A; provided, however, that any portion of an Agreed Sum or Actual Cost attributable to Betterment shall be allocated 100% to the Owner in accordance with Paragraph 10. All costs charged to the DB Contractor by the Owner shall be reasonable and shall be computed using rates and schedules not exceeding those applicable to similar work performed by or for the Owner at the Owner's expense. Payment of the costs allocated to the DB Contractor pursuant to this Agreement (if any) shall be full compensation to the Owner for all costs incurred by the Owner in Adjusting the Owner Utilities (including without limitation costs of relinquishing and/or acquiring right of way).
- 7. <u>Billing, Payment, Records and Audits: Actual Cost Method</u>. The following provisions apply if the Owner's costs are developed under procedure (1) or (2) described in Paragraph 5(b):
  - (a) After (i) completion of all Adjustment work to be performed pursuant to this Agreement, (ii) the DB Contractor's final inspection of the Adjustment work by Owner hereunder (and resolution of any deficiencies found), and (iii) receipt of an invoice complying with the applicable requirements of Paragraph 9, the DB Contractor shall pay to the Owner an amount equal to 90% of the DB Contractor's share of the Owner's costs as shown in such final invoice (less amounts previously paid, and applicable credits). After completion of the DB Contractor's audit referenced in Paragraph 7(c) and the parties' mutual determination of any necessary adjustment to the final invoice resulting therefrom, the DB Contractor shall make any final payment due so that total payments will equal the total amount of the DB Contractor's share reflected on such final invoice (as adjusted, if applicable).
  - (b) When requested by the Owner and properly invoiced in accordance with Paragraph 9, the DB Contractor shall make intermediate payments to the Owner based upon the progress of the work completed at not more than monthly intervals, and such payments shall not exceed 90% of the DB Contractor's share of the Owner's eligible costs as shown in each such invoice (less applicable credits). Intermediate payments shall not be construed as final payment for any items included in the intermediate payment.
  - (c) The Owner shall maintain complete and accurate cost records for all work performed pursuant to this Agreement. The Owner shall maintain such records for four (4) years after receipt of final payment hereunder. The DB Contractor and their respective representatives shall be allowed to audit such records during the Owner's regular business hours. Unsupported charges will not be considered eligible for reimbursement. The parties shall mutually agree upon (and shall promptly implement by payment or refund, as applicable) any financial adjustment found necessary by the DB Contractor's audit. TxDOT, the Federal Highway Administration (FHWA), and their respective representatives also shall be allowed to audit such records upon reasonable notice to the Owner, during the Owner's regular business hours.

- 8. <u>Billing and Payment: Agreed Sum Method</u>. If the Owner's costs are developed under procedure (3) described in Paragraph 5(b), then the DB Contractor shall pay its share of the Agreed Sum to the Owner after completion of:
  - (a) All Adjustment work to be performed pursuant to this Agreement;
  - (b) The DB Contractor's final inspection of the Adjustment work by Owner hereunder (and resolution of any deficiencies found); and
  - (c) The receipt of an invoice complying with the applicable requirements of Paragraph 9.
- 9. <u>Invoices</u>. If the Owner's costs are developed under procedure (1) or (2) described in Paragraph 5(b), then Owner shall list each of the services performed, the amount of time spent and the date on which the service was performed. The original and three (3) copies of each invoice shall be submitted to the DB Contractor at the address for notices stated in Paragraph 22, unless otherwise directed by the DB Contractor pursuant to Paragraph 23, together with:
  - (a) Such supporting information to substantiate all invoices as reasonably requested by the DB Contractor; and
  - (b) Such waivers or releases of liens as the DB Contractor may reasonably require.

The Owner shall make commercially reasonable efforts to submit final invoices not later than 120 days after completion of work. Final invoices shall include any necessary quitclaim deeds pursuant to Paragraph 16, and all applicable record drawings accurately representing the Adjustment as installed. The Owner hereby acknowledges and agrees that any right it may have for reimbursement of any of its costs not submitted to the DB Contractor within 12 months following completion of all Adjustment work to be performed by both parties pursuant to this Agreement shall be deemed to have been abandoned and waived. Invoices shall clearly delineate total costs and those costs that are reimbursable pursuant to the terms of this Agreement.

### 10. **Betterment**.

- (a) For purposes of this Agreement, the term "Betterment" means any upgrading of an Owner Utility being adjusted that is not attributable to the construction of the Project and is made solely for the benefit of and at the election of the Owner, including but not limited to an increase in the capacity, capability, efficiency or function of the adjusted Utility over that provided by the existing Utility facility or an expansion of the existing Utility facility; provided, however, that the following are not considered Betterments:
  - (1) Any upgrading which is required for accommodation of the Project;
  - (2) Replacement devices or materials that are of equivalent standards although not identical;
  - (3) Replacement of devices or materials no longer regularly manufactured with the next highest grade or size;
  - (4) Any upgrading required by applicable Laws, regulations or ordinances;

- (5) Replacement devices or materials which are used for reasons of economy (e.g., non-stocked items may be uneconomical to purchase); or
- (6) Any upgrading required by the Owner's written "standards" meeting the requirements of Paragraph 3(a)(4) and deemed to be of direct benefit to the Project.

[Include the following for fiber optic Owner Utilities only:] Extension of an Adjustment to the nearest splice boxes shall not be considered a Betterment if required by the Owner in order to maintain its written telephony standards.

	in order to maintain its written telephony standards.					
(b)	It is understood and agreed that the DB Contractor will not pay for any Betterments and that the Owner shall not be entitled to payment therefor. No Betterment may be performed in connection with the Adjustment of the Owner Utilities which is incompatible with the Project or the Ultimate Configuration or which cannot be performed within the other constraints of applicable Law and any applicable governmental approvals, including without limitation the scheduling requirements thereunder. Accordingly, the parties agree as follows [check the one (1) box that applied and complete if appropriate]:					
		The Ad Bettern	djustment of the Owner Utilities pursuant to the Plans does not include any ment.			
		to the owith 2 comparpursua (ii) the hereby costs calcular Owner	Owner Utilities by reason of [insert explanation, e.g. "replacing 12" pipe 14" pipe]: The Owner has provided to the DB Contractor rative estimates for (i) all costs for work to be performed by the Owner not to this Agreement, including work attributable to the Betterment, and a cost to perform such work without the Betterment, which estimates are approved by the DB Contractor. The estimated amount of the Owner's for work hereunder which is attributable to Betterment is \$, ted by subtracting (ii) from (i). The percentage of the total cost of the 's work hereunder which is attributable to Betterment is, ted by subtracting (ii) from (i), which remainder shall be divided by (i).			
(c)	If Paragraph 10(b) identifies Betterment, then the following shall apply:					
	(1)	If the Owner's costs are developed under procedure (3) described in Para 5(b), then the Agreed Sum stated in that Paragraph includes any credits due DB Contractor on account of the identified Betterment, and no further adjus shall be made on account of same.				
	Paragr <i>Betteri</i>		Owner's costs are developed under procedure (1) or (2) described in aph 5(b), the parties agree as follows [If Paragraph 10(b) identifies nent and the Owner's costs are developed under procedure (1) or (2), the one (1) appropriate provision]:			
			The estimated cost stated in Paragraph 10(b) is the agreed and final amount due for Betterment hereunder. Accordingly, each intermediate invoice submitted pursuant to Paragraph 7(b) shall include a credit for an			


appropriate percentage of the agreed Betterment amount, proportionate to the percentage of completion reflected in such invoice. The final invoice submitted pursuant to Paragraph 7(a) shall reflect the full amount of the agreed Betterment credit. For each invoice described in this paragraph, the credit for Betterment shall be applied before calculating the DB Contractor's share (pursuant to Paragraph 6) of the cost of the Adjustment work. No other adjustment (either up or down) shall be made based on actual Betterment costs.

The Owner is responsible for the actual cost of the identified Betterment, determined by *multiplying* (a) the Betterment percentage stated in Paragraph 10(b), by (b) the actual cost of all work performed by the Owner pursuant to this Agreement (including work attributable to the Betterment), as invoiced by the Owner to the DB Contractor. Accordingly, each invoice submitted pursuant to either Paragraph 7(a) or Paragraph 7(b) shall credit the DB Contractor with an amount calculated by *multiplying* (x) the Betterment percentage stated in Paragraph 10(b), by (y) the amount billed on such invoice.

- (d) The determinations and calculations of Betterment described in this Paragraph 10 shall exclude right of way acquisition costs. Betterment in connection with right of way acquisition is addressed in Paragraph 16.
- 11. <u>Salvage</u>. For any Adjustment from which the Owner recovers any materials and/or parts and retains or sells the same, after application of any applicable Betterment credit, the DB Contractor is entitled to a credit for the salvage value of such materials and/or parts. If the Owner's costs are developed under procedure (1) or (2) described in Paragraph 5(b), then the final invoice submitted pursuant to Paragraph 7(a) shall credit the DB Contractor with the full salvage value. If the Owner's costs are developed under procedure (3) described in Paragraph 5(b), then the Agreed Sum includes any credit due to the DB Contractor on account of salvage.
- 12. <u>Utility Investigations</u>. At the DB Contractor's request, the Owner shall assist the DB Contractor in locating any Utilities (including appurtenances) which are owned and/or operated by Owner and may be impacted by the Project. Without limiting the generality of the foregoing, in order to help assure that neither the adjusted Owner Utilities nor existing, unadjusted Utilities owned or operated by the Owner are damaged during construction of the Project, the Owner shall mark in the field the location of all such Utilities horizontally on the ground in advance of Project construction in the immediate area of such Utilities.

#### 13. **Inspection and Ownership of Owner Utilities.**

- (a) The DB Contractor shall have the right, at its own expense, to inspect the Adjustment work performed by the Owner or its contractors, during and upon completion of construction. All inspections of work shall be completed and any comment provided within **five** (5) **business days** after request for inspection is received.
- (b) The Owner shall accept full responsibility for all future repairs and maintenance of said Owner Utilities. In no event shall the DB Contractor or TxDOT become responsible for making any repairs or maintenance, or for discharging the cost of same. The provisions of this Paragraph 13(b) shall not limit any rights which the Owner may have against the DB




Contractor if either party respectively damages any Owner Utility as a result of its respective Project activities.

- 14. <u>Design Changes</u>. The DB Contractor will be responsible for additional Adjustment design and responsible for additional construction costs necessitated by design changes to the Project made after approval of the Plans, upon the terms specified herein.
- 15. <u>Field Modifications</u>. The Owner shall provide the DB Contractor with documentation of any field modifications, including Utility Adjustment Field Modifications as well as minor changes as described in Paragraph 17(b), occurring in the Adjustment of the Owner Utilities.

### 16. **Real Property Interests**.

- (a) The Owner has provided, or upon execution of this Agreement shall promptly provide to the DB Contractor, documentation acceptable to TxDOT indicating any right, title or interest in real property claimed by the Owner with respect to the Owner Utilities in their existing location(s). Such claims are subject to TxDOT's approval as part of its review of the DB Contractor's Utility Assembly as described in Paragraph 2. Claims approved by TxDOT as to rights or interests are referred to herein as "Existing Utility Property Interests".
- (b) If acquisition of any new easement or other interest in real property ("Replacement Utility Property Interest") is necessary for the Adjustment of any Owner Utilities, then the Owner shall be responsible for undertaking such acquisition. The Owner shall implement each acquisition hereunder expeditiously so that related Adjustment construction can proceed in accordance with the DB Contractor's Project schedules. The DB Contractor shall be responsible for its share (if any, as specified in Paragraph 6) of the actual and reasonable acquisition costs of any such Replacement Utility Property Interest (including without limitation the Owner's reasonable overhead charges and reasonable legal costs as well as compensation paid to the landowner), excluding any costs attributable to Betterment as described in Paragraph 16(c), and subject to the provisions of Paragraph 16(e); provided, however, that all acquisition costs shall be subject to the DB Contractor's prior written approval. Eligible acquisition costs shall be segregated from other costs on the Owner's estimates and invoices. Any such Replacement Utility Property Interest shall have a written valuation and shall be acquired in accordance with applicable Law.
- (c) The DB Contractor shall pay its share only for a replacement in kind of an Existing Utility Property Interest (e.g., in width and type), unless a Replacement Utility Property Interest exceeding such standard:
  - (1) Is required in order to accommodate the Project or by compliance with applicable Law; or
  - (2) Is called for by the DB Contractor in the interest of overall Project economy.

Any Replacement Utility Property Interest which is not the DB Contractor's cost responsibility pursuant to the preceding sentence shall be considered a Betterment to the extent that it upgrades the Existing Utility Property Interest which it replaces, or in its




entirety if the related Owner Utility was not installed pursuant to an Existing Utility Property Interest. Betterment costs shall be solely the Owner's responsibility.

- (d) For each Existing Utility Property Interest located within the Project right of way, upon completion of the related Adjustment work and its acceptance by the Owner, the Owner agrees to execute a quitclaim deed or other appropriate documentation relinquishing such Existing Utility Property Interest to TxDOT, unless the affected Owner Utility is remaining in its original location or is being reinstalled in a new location within the area subject to such Existing Utility Property Interest. All quitclaim deeds or other relinquishment documents shall be subject to TxDOT's approval as part of its review of the Utility Assembly as described in Paragraph 2. For each Existing Utility Property Interest relinquished by the Owner, the DB Contractor shall do one (1) of the following to compensate the Owner for such Existing Utility Property Interest, as appropriate:
  - (1) If the Owner acquires a Replacement Utility Property Interest for the affected Owner Utility, the DB Contractor shall reimburse the Owner for the DB Contractor's share of the Owner's actual and reasonable acquisition costs in accordance with Paragraph 16(b) and subject to Paragraph 16(c); or
  - (2) If the Owner does not acquire a Replacement Utility Property Interest for the affected Owner Utility, the DB Contractor shall compensate the Owner for the DB Contractor's share of the market value of such relinquished Existing Utility Property Interest, as mutually agreed between the Owner and the DB Contractor and supported by a written valuation.

The compensation, if any, provided to the Owner pursuant to either subparagraph (i) or subparagraph (ii) above shall constitute complete compensation to the Owner for the relinquished Existing Utility Property Interest and any Replacement Utility Property Interest, and no further compensation shall be due to the Owner from the DB Contractor or TxDOT on account of such Existing Utility Property Interest or Replacement Utility Property Interest.

- (e) All Utility Joint Use Acknowledgments (UJUA) or Utility Installation Requests (UIR), Form 1082 shall be subject to TxDOT approval as part of its review of the Utility Assembly as described in Paragraph 2. A Utility Joint Use Acknowledgment is required where an Existing Utility Property Interest exists and the existing or proposed Utility will remain or be adjusted within the boundaries of the Existing Utility Property Interest. All other accommodations not located on Existing Utility Property Interests will require a Utility Installation Request, Form 1082.
- 17. <u>Amendments and Modifications</u>. This Agreement may be amended or modified only by a written instrument executed by the parties hereto, in accordance with Paragraph 17(a) or Paragraph 17(b) below:
  - (a) Except as otherwise provided in Paragraph 17(b), any amendment or modification to this Agreement or the Plans attached hereto shall be implemented by a Utility Adjustment Agreement Amendment ("UAAA") in the form of Exhibit B hereto (DB-ROW-U-UAAA-OM). The UAAA form can be used for a new scope of work with concurrence of the DB Contractor and TxDOT as long as the Design and Construction responsibilities have not changed. Each UAAA is subject to the review and approval of TxDOT, prior to



its becoming effective for any purpose and prior to any work being initiated thereunder. The Owner agrees to keep and track costs for each UAAA separately from other work being performed.

- (b) For purposes of this Paragraph 17(b), "Utility Adjustment Field Modification" shall mean any horizontal or vertical design change from the Plans included in a Utility Assembly previously approved by TxDOT, due either to design of the Project or to conditions not accurately reflected in the approved Utility Assembly (e.g., shifting the alignment of an 8 inch water line to miss a modified or new roadway drainage structure). A Utility Adjustment Field Modification agreed upon by the DB Contractor and the Owner does not require a UAAA, provided that the modified Plans have been submitted to TxDOT for its review and comment. A minor change (e.g., an additional water valve, an added Utility marker at a ROW line, a change in vertical bend, etc.) will not be considered a Utility Adjustment Field Modification and will not require a UAAA, but shall be shown in the documentation required pursuant to Paragraph 15.
- 18. **Entire Agreement**. This Agreement embodies the entire agreement between the parties and there are no oral or written agreements between the parties or any representations made which are not expressly set forth herein.
- 19. Assignment; Binding Effect; TxDOT as Third Party Beneficiary. The Owner and the DB Contractor may not assign any of its rights or delegate any of its duties under this Agreement without the prior written consent of the other parties and of TxDOT, which consent may not be unreasonably withheld or delayed; provided, however, that the DB Contractor may assign any of its rights and/or delegate any of its duties to TxDOT or to any other entity with which TxDOT contracts to fulfill the DB Contractor's obligations at any time without the prior consent of the Owner.

This Agreement shall bind the Owner, the DB Contractor and their successors and permitted assigns, and nothing in this Agreement nor in any approval subsequently provided by any party hereto shall be construed as giving any benefits, rights, remedies, or claims to any other person, firm, corporation or other entity, including, without limitation, any contractor or other party retained for the Adjustment work or the public in general; *provided*, *however*, that the Owner and the DB Contractor agree that although TxDOT is not a party to this Agreement, TxDOT is intended to be a third-party beneficiary to this Agreement.

### 20. **Breach by the Parties**.

- (a) If the Owner claims that the DB Contractor has breached any of its obligations under this Agreement, the Owner will notify the DB Contractor and TxDOT in writing of such breach, and the DB Contractor shall have **30 days** following receipt of such notice in which to cure such breach, before the Owner may invoke any remedies which may be available to it as a result of such breach; *provided*, *however*, that both during and after such period TxDOT shall have the right, but not the obligation, to cure any breach by the DB Contractor. Without limiting the generality of the foregoing:
  - (1) TxDOT shall have no liability to the Owner for any act or omission committed by the DB Contractor in connection with this Agreement; and

- (2) In no event shall TxDOT be responsible for any repairs or maintenance to the Owner Utilities adjusted pursuant to this Agreement.
- (b) If the DB Contractor claims that the Owner has breached any of its obligations under this Agreement, the DB Contractor will notify the Owner and TxDOT in writing of such breach, and the Owner shall have **30 days** following receipt of such notice in which to cure such breach, before the DB Contractor or the DB Contractor may invoke any remedies which may be available to it as a result of such breach.
- 21. <u>Traffic Control</u>. The DB Contractor shall provide traffic control or shall reimburse the Owner for the DB Contractor's share (if any, as specified in Paragraph 6) of the costs for traffic control made necessary by the Adjustment work performed by either the DB Contractor or the Owner pursuant to this Agreement, in compliance with the requirements of the Texas Manual on *Uniform Traffic Control Devices*. Betterment percentages calculated in Paragraph 10 shall also apply to the traffic control costs.
- 22. <u>Notices</u>. Except as otherwise expressly provided in this Agreement, all notices or communications pursuant to this Agreement shall be sent or delivered to the following:

Owner:

Address Line #1
Address Line #2
City, State Zip
Phone: ( ) Fax: ( ) 
DB Contractor:

Address Line #1
Address Line #2
City, State Zip
Phone: ( ) Fax: ( ) -

A party sending a notice of default of this Agreement to another party shall also send a copy of such notice to TxDOT at the following address:

TxDOT: Texas Department of Transportation

Attention: Strategic Projects Division - ROW Office

125 E. 11th Street


Austin, Texas 78701-2483

Any notice or demand required herein shall be given (a) personally, (b) by certified or registered mail, postage prepaid, return receipt requested, or (c) by reliable messenger or overnight courier to the appropriate address set forth above. Any notice served personally shall be deemed delivered upon receipt and served by certified or registered mail or by reliable messenger or overnight courier shall be deemed delivered on the date of receipt as shown on the addressee's registry or certification of receipt or on the date receipt is refused as shown on the records or manifest of the U.S. Postal Service or such courier. Any party may designate any other address for this purpose by written notice to all other parties; TxDOT may designate another address by written notice to all parties.


- 23. <u>Approvals</u>. Any acceptance, approval, or any other like action (collectively "Approval") required or permitted to be given by either the DB Contractor or the Owner pursuant to this Agreement:
  - (a) Must be in writing to be effective (except if deemed granted pursuant hereto);
  - (b) Shall not be unreasonably withheld or delayed; and if Approval is withheld, such withholding shall be in writing and shall state with specificity the reason for withholding such Approval, and every effort shall be made to identify with as much detail as possible what changes are required for Approval; and
  - (c) Except for approvals by TxDOT, and except as may be specifically provided otherwise in this Agreement, shall be deemed granted if no response is provided to the party requesting an Approval within the time period prescribed by this Agreement (or if no time period is prescribed, then **14 calendar days**), commencing upon actual receipt by the party from which an Approval is requested or required, of a request for Approval from the requesting party. All requests for Approval shall be sent out by the requesting party to the other party in accordance with Paragraph 22.

## 24. <u>Time; Force Majeure</u>.


- (a) Time is of the essence in the performance of this Agreement.
- (b) All references to "days" herein shall be construed to refer to calendar days, unless otherwise stated.
- (c) No party shall be liable to another party for any delay in performance under this Agreement from any cause beyond its control and without its fault or negligence ("Force Majeure"), such as acts of God, acts of civil or military authority, fire, earthquake, strike, unusually severe weather, floods or power blackouts. If any such event of Force Majeure occurs, the Owner agrees, if requested by the DB Contractor, to accelerate its efforts hereunder if reasonably feasible in order to regain lost time, so long as the DB Contractor agrees to reimburse the Owner for the reasonable and actual costs of such efforts.
- 25. <u>Continuing Performance</u>. In the event of a dispute, the Owner and the DB Contractor agree to continue their respective performance hereunder to the extent feasible in light of the dispute, including paying billings, and such continuation of efforts and payment of billings shall not be construed as a waiver of any legal right.
- 26. **Equitable Relief**. The DB Contractor and the Owner acknowledge and agree that delays in Adjustment of the Owner Utilities will impact the public convenience, safety and welfare, and that (without limiting the parties' remedies hereunder) monetary damages would be inadequate to compensate for delays in the construction of the Project. Consequently, the parties hereto (and TxDOT as well, as a third party beneficiary) shall be entitled to specific performance or other equitable relief in the event of any breach of this Agreement which threatens to delay construction of the Project; *provided*, *however*, that the fact that specific performance or other equitable relief may be granted shall not prejudice any claims for payment or otherwise related to performance of the Adjustment work hereunder.



- Authority. The Owner and the DB Contractor each represent and warrant to the other party that the warranting party possesses the legal authority to enter into this Agreement and that it has taken all actions necessary to exercise that authority and to lawfully authorize its undersigned signatory to execute this Agreement and to bind such party to its terms. Each person executing this Agreement on behalf of a party warrants that he or she is duly authorized to enter into this Agreement on behalf of such party and to bind it to the terms hereof.
- 28. <u>Cooperation</u>. The parties acknowledge that the timely completion of the Project will be influenced by the ability of the Owner (and its contractors) and the DB Contractor to coordinate their activities, communicate with each other, and respond promptly to reasonable requests. Subject to the terms and conditions of this Agreement, the Owner and the DB Contractor agree to take all steps reasonably required to coordinate their respective duties hereunder in a manner consistent with the DB Contractor's current and future construction schedules for the Project. The Owner further agrees to require its contractors to coordinate their respective work hereunder with the DB Contractor.
- 29. <u>Termination</u>. If the Project is canceled or modified so as to eliminate the necessity of the Adjustment work described herein, then the DB Contractor shall notify the Owner in writing and the DB Contractor reserves the right to thereupon terminate this Agreement. Upon such termination, the parties shall negotiate in good faith an amendment that shall provide mutually acceptable terms and conditions for handling the respective rights and liabilities of the parties relating to such termination.
- 30. **Nondiscrimination**. Each party hereto agrees, with respect to the work performed by such party pursuant to this Agreement that such party shall not discriminate on the grounds of race, color, sex, national origin or disability in the selection and/or retention of contractors and consultants, including procurement of materials and leases of equipment.
- 31. Applicable Law, Jurisdiction and Venue. This Agreement shall be governed by the Laws of the State of Texas, without regard to the conflict of laws principles thereof. Venue for any action brought to enforce this Agreement or relating to the relationship between any of the parties shall be the District Court of \_\_\_\_\_ County, Texas [or the United States District Court for the Western District of Texas (Austin)].
- 32. **Relationship of the Parties.** This Agreement does not in any way, and shall not be construed to, create a principal/agent or joint venture relationship between the parties hereto and under no circumstances shall the Owner or the DB Contractor be considered as or represent itself to be an agent of the other.
- 33. Waiver of Consequential Damages. No party hereto shall be liable to any other party to this Agreement, whether in contract, tort, equity, or otherwise (including negligence, warranty, indemnity, strict liability, or otherwise), for any punitive, exemplary, special, indirect, incidental, or consequential damages, including, without limitation, loss of profits or revenues, loss of use, claims of customers, or loss of business opportunity.
- 34. <u>Captions</u>. The captions and headings of the various paragraphs of this Agreement are for convenience and identification only, and shall not be deemed to limit or define the content of their respective paragraphs.



- 35. <u>Counterparts</u>. This Agreement may be executed in any number of counterparts. Each such counterpart hereof shall be deemed to be an original instrument but all such counterparts together shall constitute one (1) and the same instrument.
- 36. <u>Effective Date</u>. This Agreement shall become effective upon the later of (a) the date of signing by the last party (either the Owner or the DB Contractor) signing this Agreement, and (b) the date of TxDOT's approval as indicated by the signature of TxDOT's representative below.



APPROVED BY:


	XAS DEPARTMENT OF	OWNER
TK	ANSPORTATION	OWNER
Ву:	[Printed Name]	By: [Print Owner Name]
By:	Authorized Signature	By: Duly Authorized Representative
	<u>District Engineer (or designee)</u>	[Title] [Company]
	Date:	Date:
		DB CONTRACTOR
		$\mathrm{Bv}^{\cdot}$

[Print Name]

[Title]
[Company]

Date: \_\_\_\_\_

Duly Authorized Representative



## UTILITY JOINT USE ACKNOWLEDGMENT REIMBURSABLE UTILITY ADJUSTMENT

	Agreement No.:	
ROW CSJ:	 County:	
District:	 Highway:	
Fed. Proj. No.:	 Limits:	
Projected Letting Date:	 From to	

WHEREAS, the <u>State of Texas</u>, ("State"), acting by and through the Texas Department of Transportation ("TxDOT"), proposes to make certain highway improvements on that section of the above-indicated highway; and

WHEREAS, the \_\_\_\_\_\_, ("Utility"), proposes to adjust or relocate certain of its facilities, if applicable, and retain title to any property rights it may have on, along or across, and within or over such limits of the highway right of way as indicated by the location map attached hereto.

**NOW, THEREFORE**, in consideration of the covenants and acknowledgments herein contained, the parties mutually agree as follows:

It is agreed that joint usage for both highway and utility purposes will be made of the area within the highway right of way limits as such area is defined and to the extent indicated on the aforementioned plans or sketches. Nothing in this Acknowledgment shall serve to modify or extinguish any compensable property interest vested in the **Utility** within the above described area. If the facilities shown in the aforementioned plans need to be altered or modified or new facilities constructed to either accommodate the proposed highway improvements or as part of **Utility's** future proposed changes to its own facilities, **Utility** agrees to notify **TxDOT** at least 30 days prior thereto, and to furnish necessary plans showing location and type of construction, unless an emergency situation occurs and immediate action is required. If an emergency situation occurs and immediate action is required, **Utility** agrees to notify **TxDOT** promptly. If such alteration, modification or new construction is in using said highway, **TxDOT** shall have the right, after receipt of such notice, to prescribe such regulations as necessary for the protection of the highway facility and the traveling public using said highway. Such regulations shall not extend, however, to requiring the placement of intended overhead lines underground or the routing of any lines outside of the area of joint usage above described.

If **Utility's** facilities are located along a controlled access highway, **Utility** agrees that ingress and egress for servicing its facilities will be limited to frontage roads where provided, nearby or adjacent public roads and streets, or trails along or near the highway right of way lines which only connect to an intersecting road. Entry may be made to the outer portion of the highway right of way from any one or all access points. Where supports, manholes or other appurtenances of the **Utility's** facilities are located in medians or interchange areas, access from the through-traffic roadways or ramps will be allowed by permit issued by the **State** to the **Utility** setting forth the conditions for policing and other controls to protect highway users. In an emergency situation, if the means of access or service operations as herein provided will not permit emergency repairs as required for the safety and welfare of the public, the **Utility** shall have a temporary right of access to and from the through-traffic roadways and ramps as necessary to accomplish the required repairs, provided **TxDOT** is notified immediately highway traffic. Except as expressly provided herein, the **Utility's** rights of access to the through-traffic roadways and/or ramps shall be subject to the same rules and regulations that apply to the general public.

If **Utility's** facilities are located along a non-controlled access highway, the **Utility's** rights of ingress and egress to the through-traffic roadways and/or ramps are subject to the same rules and regulations that apply to the general public.



**Participation in actual costs incurred by the Utility** for any future adjustment, removal or relocation of utility facilities required by highway construction shall be in accordance with applicable laws of the State of Texas.

**Utility** will, by written notice, advise **TxDOT** of the beginning and completion dates of the adjustment, removal or relocation, and thereafter, agrees to perform such work diligently, and to conclude said adjustment, removal or relocation by the stated completion date. The completion date shall be extended for delays caused by events outside **Utility's** control, including an event of Force Majeure, which shall include a strike, war or act of war (whether an actual declaration of war is made or not), insurrection, riot, act of public enemy, accident, fire, flood or other act of God, sabotage, or any other event in which **Utility** has exercised all due care in the prevention thereof so that the causes or other events are beyond the control and without the fault or negligence of **Utility**.


It is expressly understood that **Utility** conducts the new installation, adjustment, removal and/or relocation at its own risk and that **TxDOT** makes no warranties or representations regarding the existence or location of utilities currently within its right of way.

The **Utility** and the **State**, by execution of this Acknowledgment, do not waive or relinquish any right that they may have under the law.

The signatories to this Acknowledgment warrant that each has the authority to enter into this Acknowledgment on behalf of the party represented.


**IN WITNESS WHEREOF**, the parties hereto have affixed their signatures.

UTILITY		EXECUTION RECOMMENDED:
Utility:		
•	Name of Utility	District Engineer, District
By:		
	Authorized Signature	THE STATE OF TEXAS
	Print or Type Name	Executed and approved for the Texas Transportation Commission for the purpose and effect of activating and/or carrying out the orders,
Title:		established policies or work programs heretofore approved and authorized by the Texas Transportation Commission.
Date:		By:  District Engineer (or designee)
		Date:



## **DB Contractor's Utility Design Coordinator**

	Utility 1	No Conflict Sign-Off Form
Utility Design Coordinate	ator:	
Date plans received:		
Utility Company:		
Assembly "U" number:	<u> </u>	
Type of Utilities:		
Date on Utility's plans:		No. of sheets in Utility's plans:
of the above referenced	d Utility Plans conce	UDC) on behalf of DB Contractor () certify that a reviewerning the proposed highway improvements on the has any conflicts between the Utility's proposed relocation and any
walls, traffic signals,	illumination, signs	I to pavement structures, drainage facilities, bridges, retaining, foundations, duct/conduit, ground boxes, erosion contro DB Contractor-Managed Utilities.
Any design changes t Contractor's Utility Ma		the signing of this form will be coordinated through DE ed Utility Owner.
Check box if an	ny areas of concern a	and insert comments below:
Utility Design Coordinator: (UDC)	(Signature)	Date
	(Print Name)	
Utility Coordination	(Print Name)	
Firm:	,	



## **DB** Contractor's Utility Manager

	Utility I	No Conflict Sign	n-Off Form
Utility Manager:			
Date plans received:			
Utility Company:			
Assembly "U" number	r:		
Type of Utilities:			
Date on Utility's plans	<u></u>	No. of she	ets in Utility's plans:
the above referenced Used to completed and have existing and/or proposed. The proposed Utility I	Itility Plans concerning not identified any coded Utilities.  Plans conform to Title	ng the proposed conflicts between	DB Contractor () certify that a review of highway improvements on the has been en the Utility's proposed relocation and any as Administrative Code, Section 21.31 – 21.56
of the Utility Accomm	lodation Rules.		
Check box if a	any areas of concern a	and insert comm	ents below:
Utility Manager:	(6:		
(UM)	(Signature)		Date
Utility Design	(Print Name)		
Coordinator: (UDC)	(Signature)		Date
	(Print Name)		
Utility Coordination Firm:			
	(Print Name)		

Texas Department of Transportation
Technical Provisions
for
Southern Gateway
Design-Build Project

Attachment 19-1

Baseline

Performance and Measurement Table

MENT GORY	REF	ELEMENT	PERFORMANCE OBJECTIVE	DEFECT	T REMEDY	PERIOD	INSPECTION AND MEASUREMENT METHOD	REF	MEASUREMENT RECORD	TARGE
				Cat 1	Cat 1	Cat 2				
				Hazard Mitigation	Permanent Remedy	Permanent Repair				
DWAY			the Maintenance Limits						T	
	0.1	Obstructions and Debris	Roadway and clear zone free from obstructions and debris	2 hrs	N/A	N/A	Visual Inspection	0.1.1	Number of obstructions and debris	Nil
	0.2	Pavement	All roadways have a smooth surface course (including bridge decks, covers, gratings, frames and boxes) with adequate skid resistance and free from Defects.	24 hrs	28 days	28 days	Failures including potholes, base failures, punchouts and concrete pavement failures	0.2.1	Occurrence of any failure	Nil
•	0.3	Temporary Pavement/Cross Overs	Crossovers and other paved areas are free of Defects.	24 hrs	28 days	28 days	Failures including potholes, base failures, punchouts and concrete pavement failures	0.3.1	Occurrence of any failure	Nil
•	0.4	Edge Dropoffs	No edge dropoffs	24 hrs	28 days	28 days	Physical measurement of edge drop-off level compared to adjacent surface	0.4.1	Instances of edge drop-off greater than 2" (Number)	Nil
DWAY	- New	L Alignments on Recon	structed Pavement		1		1		1	
	1.1	Ruts	All roadways are free from surface depressions in wheel path exceeding measurement record thresholds.	24 hours	28 days	28 days	Manual. Unless otherwise state sections as described in the Pa a. Depth as measured using an automated device in	ed, pavei	ADOT's Pavement Management Information System Rater's ment performance measurement records relate to 0.1-mile Management Information System Rater's Manual.  Percentage of wheel path length with ruts greater than 1/4" in depth in each Performance Section.  • Mainlanes, shoulders, and ramps - less than or equal to	1009
							compliance with TxDOT Standards.		3% • Cross streets - less than or equal to 3%	
							Standards.  b. 10-ft straight edge used to measure rut depth for localized	1.1.2	3% • Cross streets - less than or equal to 3% • Frontage roads - less than or equal to 10%	1009
	1.2	Ride quality	All roadways have a smooth surface course (including bridge deck approaches, covers, gratings, frames and boxes).	24 hours	28 days	28 days	Standards.  b. 10-ft straight edge used to	1.1.2	3% • Cross streets - less than or equal to 3% • Frontage roads - less than or equal to 10%	100

ELEMENT CATEGORY	REF	ELEMENT	PERFORMANCE OBJECTIVE	DEFECT	REMEDY	PERIOD	INSPECTION AND MEASUREMENT METHOD	REF	MEASUREMENT RECORD	TARGET
				Cat 1	Cat 1	Cat 2				
				Hazard Mitigation	Permanent Remedy	Permanent Repair				
	1.2	Ride Quality						1.2.3	For 100% of all Performance Sections that include a bridge deck and/or bridge approach slab, maximum 1/4" variation of the pavement surface from the testing edge of the straightedge between any two straightedge contact points with the pavement surface, measured at any location within the 100 feet length of pavement on either side of the bridge deck. For clarification this measurement shall allow one contact point of the straightedge on the traveled surface supported by the structure and the other contact point on the pavement approach to the structure.	100%
							a. Measurement of International Roughness Index (IRI) according to TxDOT standard Tex-1001-S, Operating Inertial Profilers and Evaluating Pavement Profiles.	1.2.4	For 100% of all mainlane Performance Sections that include a bridge deck and/or bridge approach slab, excluding the IRI profile lengths on bridge deck and the 100 feet of pavement on either side of the bridge deck, average IRI for each Performance Section is less than or equal to 95" per mile.	100%
								1.2.5	For 100% of all Performance Sections, no localized roughness deviations calculated in accordance with the method set forth in Section 7 of TEX-1001-S exceeding 0.15" or less than -0.15" (positive deviations are bumps and negative deviations are dips).	100%
	1.3	Not used								
	1.4	Not used								
	1.5	Not used								
	1.6	Failures	All roadways are free from failures.	24 hours	28 days	N/A	Physical measurement	1.6.1	No failures exceeding the failure criteria set forth in the TxDOT PMIS Rater's Manual, including potholes, base failures, punchouts and jointed concrete pavement failures.	100%
	1.7	Edge drop-offs	All roadways are free from edge drop-offs exceeding measurement record thresholds.	24 hours	28 days	28 days	Physical measurement	1.7.1	No edge drop-off greater than 2".	100%
	1.8	Wet weather crash performance	Road users warned of potential skidding hazards.	24 hours	28 days	N/A	Visual inspection	1.8.1	Road Users warned of potential skidding hazard where a requirement for corrective action is identified.	100%
	1.9	Joints in concrete	All joints exceeding measurement record thresholds in concrete paving are sealed.	24 hours	28 days	28 days	Visual inspection	1.9.1	No unsealed joints with width greater than 1/4".	100%
			No tied longitudinal joint separation exceeding measurement record thresholds.					1.9.2	No tied longitudinal joint width greater than 1/4"	100%
			No longitudinal or transverse joint discontinuity / faulting exceeding measurement record thresholds.					1.9.3	No individual longitudinal or transverse joint with discontinuity / faulting greater than 1/4" between two sides of any joint.	100%
			No expansion joint separation exceeding measurement record thresholds.					1.9.4	No expansion joint width greater than 1.0".	100%

ELEMENT ATEGORY	REF	ELEMENT	PERFORMANCE OBJECTIVE	DEFECT	REMEDY	PERIOD	INSPECTION AND MEASUREMENT METHOD	REF	MEASUREMENT RECORD	TARGET
				Cat 1	Cat 1	Cat 2				
				Hazard Mitigation	Permanent Remedy	Permanent Repair				
DRAINAGE		l.								
		Pipes, ditches, channels, catch basins, inlets, manholes and outfalls	Each element of the drainage system is maintained in its proper function by cleaning, clearing and/or emptying as appropriate including any vegetation, debris and silt from the point at which water drains from the travel way to the outfall or drainage way.	24 hours	28 days	28 days	Visual inspection	2.1.1	Performance objective met.	100%
	2.2	Drainage treatment devices	Drainage treatment and balancing systems, flow and spillage control devices function correctly, are free of silt and debris and their location and means of operation is recorded adequately to permit their correct operation in Emergency.	24 hours	28 days	28 days	Visual inspection	2.2.1	Performance objective met.	100%
	2.3	Travel way	The travel way is free from water to the extent that such water would represent a hazard because of its position or depth.	24 hours	28 days	6 months	Visual inspection	2.3.1	Performance objective met.	100%
	2.4	Discharge systems	Surface water discharge systems perform their proper function and discharge to groundwater and waterways complies with the relevant legislation and permits.	24 hours	28 days	3 months	Visual inspection	2.4.1	Performance objective met.	100%
	2.5	Protected species	Named species and habitats are protected.	24 hours	28 days	6 months	Visual inspection	2.5.1	Performance objective met.	100%
	2.6	Erosion	Address erosion greater than 12" deep along ditches, swales, ponds, and channels.	24 hours	28 days	28 days	Visual inspection	2.6.1	Performance objective met.	100%
		Channels and ditches  – Permanent Erosion Control Measures	Where permanent erosion control measures such as rock or concrete riprap are utilized: free of undermined or damaged erosion control measures.	24 hours	28 days	28 days	Visual inspection	2.7.1	Performance objective met.	100%

ELEMENT CATEGORY	REF	ELEMENT	PERFORMANCE OBJECTIVE	DEFECT	REMEDY	PERIOD	INSPECTION AND MEASUREMENT METHOD	REF	MEASUREMENT RECORD	TARGET
				Cat 1	Cat 1	Cat 2				
				Hazard Mitigation	Permanent Remedy	Permanent Repair				
) STRUCTUR	RES	•			}	•				
,	3.1	Structure components (Structures having an opening measured along the center of the roadway of more than 20 feet between faces of abutments or spring lines of arches or extreme ends of the openings for multiple box culverts or multiple pipes that are 60 inches or more in diameter and that have a clear distance between openings of less than half of the smallest pipe diameter)	chambers • blocked drainage holes in structural components • defects in joint sealants • defects in pedestrian protection measure • scour damage • corrosion of rebar	24 hours	28 days	6 months	(a) The National Bridge Inspection Standards (NBIS) of the Code of Federal Regulations, 23 Highways – Part 650 (b) The TxDOT Bridge Inspection Manual (c) The Federal Highway Administration's Bridge Inspector's Reference Manual (d) Visual Inspection	3.1.1	Performance objective is met and records maintained as required in the TxDOT Bridge Inspection Manual.	100%
			v) Bearings and bearing seats are:  • properly aligned horizontally and vertically  • clean and in full contact with each other  (vi) Sliding and roller surfaces are clean and greased to ensure satisfactory performance.  Additional advice contained in bearing manufacturers' instructions in the structure maintenance manual is followed.  (vii) Special finishes are clean and perform to the appropriate standards.  (viii) All non-structural items such as hoists and electrical fixings, operate correctly, are clean and lubricated as appropriate, in accordance with the manufacturer's recommendations and certification of lifting devices is maintained.					3.1.2	Condition rating equal to or greater than seven (7) for any deck, superstructure or substructure.	
	3.2	Non-bridge class culverts	Non-bridge class culverts are free of:  • vegetation, debris and silt  • defects in sealant at movement joints  • scour damage  • corrosion of rebar  • impact damage	24 hours	28 days	28 days	Visual inspection	3.2.1	Performance objective met.	100%
	3.3	Not Used								
	3.4	Gantries and high- masts	Sign signal gantries, high-masts are structurally sound and free of:  loose nuts and bolts  defects in surface protection systems	24 hours	28 days	6 months	Visual inspection	3.4.1	Performance objective met.	100%

ELEMENT CATEGORY	REF	ELEMENT	PERFORMANCE OBJECTIVE	DEFECT REMEDY PERIOD		INSPECTION AND MEASUREMENT METHOD		MEASUREMENT RECORD	TARGET	
				Cat 1	Cat 1	Cat 2				
				Hazard Mitigation	Permanent Remedy	Permanent Repair				
	3.5	Access points	All hatches and points of access have fully operational and lockable entryways	24 hours	28 days	6 months	Visual Inspection	3.5.1	Performance objective met.	100%
	3.6	Retaining walls	Retaining walls are free of:  undesirable vegetation  defects in sealed joints  defects in pedestrian protection  scour damage corrosion of rebar  paint system failure  concrete spalling impact damage blocked weep holes Parapets are free of: loose nuts and bolts blockage of drain holes undesirable vegetation impact damage concrete spalling	24 hours	28 days	28 days	Visual inspection	3.6.1	Performance objective met.	100%

ELEMENT CATEGORY	REF	ELEMENT	PERFORMANCE OBJECTIVE	DEFECT	T REMEDY	PERIOD	INSPECTION AND MEASUREMENT METHOD	REF	MEASUREMENT RECORD	TARGET
				Cat 1	Cat 1	Cat 2				
				Hazard Mitigation	Permanent Remedy	Permanent Repair				
PAVEMEN	T MARK	INGS. OBJECT MARK	ERS, BARRIER MARKERS AND DELINEATORS							
		Pavement markings	Pavement markings are:	24 hours	28 days	28 days	a) Markings - General			
			clean and visible during the day and at night     whole and complete and of the correct color, type, width and length     placed to meet the TMUTCD and TxDOT's Pavement Marking Standard Sheets				Visual inspection (to include a record of visibility of markings under low beam headlights.)	4.1.1	Performance Requirement met	100%
			Pavement Marking Standard Sneets				b) Profile Markings			
							Visual inspection	4.1.2	Performance Requirement met	100%
	4.2	Raised reflective markers	Raised reflective pavement markers are:  • clean and clearly visible  • of the correct color and type  • reflective or retroreflective in accordance with  TXDOT standards  • correctly located, aligned and at the correct level  • are firmly fixed  • are in a condition that will ensure that they remain at the correct level.	24 hours	28 days		Visual inspection	4.2.1	Performance Requirement met	100%
	4.3	Delineators & markers	Object markers and delineators are:  clean and visible  of the correct color and type  legible and reflective  straight and vertical	24 hours	28 days	28 days	Visual inspection	4.3.1	Performance Requirement met	100%
CURBS, G			RS AND IMPACT ATTENUATORS							
	5.1	Curbs	Curbs are free of separation and are in proper grade and alignment.	24 hours	28 days	28 days	Visual inspection	5.1.1	Performance Requirement met	100%
	5.2	Guardrails and safety barriers	All guardrails, safety barriers, and concrete barriers are maintained free of defects and are appropriately placed. New permanent guardrail and safety barriers are correctly installed at the correct height and distance from roadway or obstacles.	24 hours	28 days	28 days	Visual inspection	5.2.1	Performance Requirement met	100%
	5.3	Impact attenuators	All impact attenuators are appropriately placed, correctly installed, and free of damage.	24 hours	28 days	6 months	Visual inspection	5.3.1	Performance Requirement met	100%

ELEMENT CATEGORY	REF	ELEMENT	PERFORMANCE OBJECTIVE	DEFEC	T REMEDY	PERIOD	INSPECTION AND MEASUREMENT METHOD	REF	MEASUREMENT RECORD	TARGET
				Cat 1	Cat 1	Cat 2				
	GNS			Hazard Mitigation	Permanent Remedy	Permanent Repair				
6) TRAFFIC S	IGNS									
	6.1	General – All signs	(i) Signs are clean, correctly located, clearly visible, legible, reflective, at the correct height and free from structural and electrical defects (ii) Identification markers are provided, correctly located, visible, clean and legible (iii) Sign mounting posts are vertical, structurally sound and rust free (iv) All break-away sign mounts are clear of silt or other debris that could impede break-away features and shall have correct stub heights (v) Obsolete and redundant signs are removed or replaced as appropriate (vi) Visibility distances meet the stated requirements (vii) Sign information is of the correct size, location, type and wording to meet its intended purpose and any statutory requirements (viii) All structures and elements of the signing system are kept clean and free from debris and have clear access provided (ix) All replacement and repair materials and equipment are in accordance with the requirements of the TMUTCD	24 hours	28 days	28 days	Visual inspection	6.1.1	Performance Requirement met	100%
	6.2	Warning and regulatory signs	Requirements as 6.1, plus: Warning and regulatory signs are clean, legible and	2 hours	24 hours	N/A	Visual inspection	6.2.1	Performance Requirement met	100%
7) TRAFFIC S	ICNALS		undamaged.							
.,,	7.1	General	(i) Traffic signals and their associated equipment shall be:  • clean and visible  • correctly aligned and operational  • free from damage caused by accident or vandalism  • bulbs are not burned out (ii) Signal timing and operation is correct (iv) Comply with National Electric Code regulations. (iii) Traffic signals are structurally sound. (v) Signals have identification markers and the telephone number for reporting faults are correctly located, clearly visible, clean and legible. (vi) Contingency plans are in place to rectify Category 1 Defects not immediately repairable to assure alternative traffic control is provided during a period of failure.	2 hours	24 hours	28 days	Visual inspection	7.1.1	Performance Requirement met	100%
	7.2	Pedestrian elements and vehicle detectors	All pedestrian elements and vehicle detectors are correctly positioned and fully functional.	24 hours	28 days	28 days	Visual inspection	7.2.1	Performance Requirement met	100%

ELEMENT CATEGORY	REF	ELEMENT	PERFORMANCE OBJECTIVE	DEFECT	T REMEDY	PERIOD	INSPECTION AND MEASUREMENT METHOD	REF	MEASUREMENT RECORD	TARGET
				Cat 1	Cat 1	Cat 2				
				Hazard Mitigation	Permanent Remedy	Permanent Repair				
8) LIGHTING			<u> </u>	•						
	8.1	Roadway lighting – General	i) All lighting is free from defects and provides acceptable uniform lighting quality ii) Lanterns are clean, clearly visible and correctly positioned iii) Lighting units are free from accidental damage or vandalism iv) Columns are upright, correctly founded, visually acceptable and structurally sound	24 hours	28 days	28 days	Night time inspection or automated logs	8.1.1	Performance Requirement met	100%
	8.2	Sign lighting	Sign lighting is fully operational.	24 hours	28 days	28 days	Night time inspection or automated logs	8.2.1	Performance Requirement met	100%
	8.3	Aesthetic lighting	Aesthetic lighting is fully operational.	24 hours	28 days	28 days	Night time inspection or automated logs	8.3.1	Performance Requirement met	100%
	8.4	Electrical supply	Electricity supply, feeder pillars, cabinets, switches and fittings are electrically, mechanically and structurally sound and functioning.	24 hours	7 days	28 days	Testing to meet National Electric Code regulations, visual inspection	8.4.1	Performance Requirement met	100%
	8.5	Access panels	All access panels in place and secure at all times.	24 hours	7 days	28 days	Visual Inspection	8.5.1	Performance Requirement met	100%
	8.6	High-mast lighting	(i) All high-mast luminaries functioning on each pole (ii) All obstruction lights are present and working (if required) (iii) Compartment door is secure with all bolts in place (iv) All winch and safety equipment are correctly functioning and maintained without rusting or corrosion (for structural requirements refer to Element Category 3)	24 hours	7 days	28 days	Night time inspections or automated logs	8.6.1	Performance Requirement met	100%
9) FENCES. V	VALLS A	AND SOUND ABATEM	IL IENT		1					
,,,,,,,,,,,,,,,,,,,,,,,,,,,,,,,,,,,,,,,	9.1	General	Integrity and structural condition of fences, walls and/or sound abatement elements are maintained and are free of:  • blocked weep holes • undesirable vegetation • defects in joint sealants • defects in pedestrian protection • scour damage • corrosion of rebar • paint system failure • concrete spalling • impact damage	24 hours	28 days	28 days	Visual inspection and structural assessment if visual inspection warrants	9.1.1	Performance Requirement met	100%

ELEMENT CATEGORY	REF	ELEMENT	PERFORMANCE OBJECTIVE	DEFECT	REMEDY	PERIOD	INSPECTION AND MEASUREMENT METHOD	REF	MEASUREMENT RECORD	TARGET
				Cat 1	Cat 1	Cat 2				
				Hazard Mitigation	Permanent Remedy	Permanent Repair				
10) ROADSID			h specified minimum condition)			-				
		Vegetated areas – Except landscaped areas – General	Vegetation is maintained so that:  (i) Height of grass and weeds is kept within the limits described for rural or urban areas. Mowing begins before vegetation reaches the maximum height.  (ii) Spot mowing at intersections, ramps or other areas maintains visibility of appurtenances and sight distance.  (iii) Grass or vegetation does not encroach into or on paved shoulders, mainlanes, sidewalks, islands, riprap, traffic barrier or curbs.  (iv) A herbicide program is undertaken in accordance with the TxDOT Roadside Vegetation Manual and the TxDOT Herbicide Operations Manual to control noxious weeds and to eliminate grass in pavement or concrete.  (v) A full width mowing cycle is completed after the first frost  (vi) Wildflowers are preserved utilizing the guidelines in the mowing specifications and TxDOT Roadside Vegetation Management Manual		7 days	28 days	Physical measurement	10.1.1	Urban Areas - Individual measurement areas have 95% of height of grass and weeds between 5" and 18".  Rural areas - Individual measurement areas have 95% of height of grass and weeds between 5" and 30".	100%
							Visual inspection	10.1.2	Other performance objectives met.	100%
	10.2	Landscaped areas	(i) All landscaped areas are maintained to their originally constructed condition. Landscaped areas are as designated in the Plans.  (ii) Mowing, litter pickup, irrigation system maintenance and operation, plant maintenance, pruning, insect, disease and pest control, fertilization, mulching, bed maintenance, watering is undertaken as per Maintenance Management Plan.  (iii) The height of grass and weeds is kept between 2" and 8". Mowing begins before vegetation reaches 8".  (iv) Damaged or dead vegetation is replaced	24 hours	7 days	28 days	Visual inspection	10.2.1	Performance objective met.	100%
	10.2	Ciro hozordo	, , ,	24 haurr	7 dove	20 do:-	Vieuglinen estion	10 2 4	Derformance chiestive met	1000/
	10.3 10.4	Fire hazards Trees, brush and ornamentals	Fire hazards are controlled.  (i) Trees, brush and ornamentals on the right of way, except in established no mow areas, are trimmed in	24 hours 24 hours	7 days 7 days	28 days 28 days	Visual inspection Visual inspection	10.3.1	Performance objective met.  Performance objective met.	100% 100%
		omanientals	except in established in line areas, are trimined in accordance with TxDOT standards.  (ii) Trees, brush and ornamentals are trimmed to insure they do not interfere with vehicles or sight distance, or inhibit the visibility of signs.  (iii) Dead trees, brush, ornamentals and branches are removed. Potentially dangerous trees or limbs are removed.  (iv) All undesirable trees and vegetation are removed. Diseased trees or limbs are treated or removed by licensed contractors.							
	10.5	Wetlands	Wetlands are managed in accordance with the permit requirements	24 hours	7 days	28 days	Visual inspection and records of compliance	10.5.1	Performance objective met.	100%

ELEMENT CATEGORY	REF	ELEMENT	PERFORMANCE OBJECTIVE	DEFECT REMEDY PERIOD		PERIOD	INSPECTION AND MEASUREMENT METHOD	REF	MEASUREMENT RECORD	TARGET
				Cat 1	Cat 1	Cat 2				
				Hazard Mitigation	Permanent Remedy	Permanent Repair				
			Compliance with TxDOT Design Standards and Americans with Disabilities Act (ADA) requirements and maintain at a standard to be free of defects as follows:  (i) unsealed cracks or joints (ii) broken sections (iii) vertical displacement or misalignment	24 hours	7 days	28 days	Visual inspection	10.6.1	Performance objective met.	100%
1) REST ARI	EAS AN	D PICNIC AREAS (NOT	USED)	•	•					
2) EARTHW	ORKS, E	MBANKMENTS AND (								
	12.1		All structural or natural failures of the embankment and cut slopes of the Project are repaired.	24 hours	28 days	6 months	Visual inspection	12.1.1	Performance objective met.	100%
	12.2	·	Slopes are maintained in general conformance to the original graded cross-sections, the replacement of landscaping materials, reseeding and revegetation for erosion control purposes and removal and disposal of all eroded materials from the roadway and shoulders.	24 hours	28 days	6 months	Visual inspection	12.2.1	Performance objective met.	100%
	12.3	Slopes – Erosion	Slopes are maintained to prevent erosion leading to further deterioration.	24 hours	28 days	3 months	Visual inspection	12.3.1	No erosion greater than six inches deep.	100%
		Erosion Control	Where permanent erosion control measures such as rock or concrete riprap are utilized: no undermined or damaged erosion control measures and keep concrete slope protection joints sealed and free from vegetation.	24 hours	28 days	3 months	Visual inspection	12.4.1	Performance objective met.	100%

ELEMENT CATEGORY	REF	ELEMENT	PERFORMANCE OBJECTIVE	DEFECT	REMEDY	PERIOD	INSPECTION AND MEASUREMENT METHOD	REF	MEASUREMENT RECORD	TARGET
				Cat 1	Cat 1	Cat 2				
				Hazard Mitigation	Permanent Remedy	Permanent Repair				
3) ITS EQUIF	MENT				•	-				
	13.1	ITS Equipment - Maintenance	All ITS equipment is fully functional and housing is functioning and free of defects.  i) All equipment and cabinet identification numbers are visible, sites are well drained and access is clear.  ii) Steps, handrails and accesses are kept in a good condition.  iii) Access to all communication hubs, ground boxes, cabinets and sites is clear.  iv) All drainage is operational and all external fixtures and fittings are in a satisfactory condition.  v) All communications cable markers, cable joint markers and duct markers are visible and missing markers are replaced.  vi) Backup power supply system is available at all times.	24 hours	14 days	28 days	Visual inspection and records of existing malfunctions	13.1.1	ITS equipment is fully functional and and Performance Requirement met.	100%
	13.2	Dynamic Message Sign Equipment	Dynamic Message Signs are free from faults such as:  i) Any signal displaying a message which is deemed to be a safety hazard.  ii) Failure of system to clear sign settings when appropriate.  iii) 2 or more contiguous sign failures that prevent control office setting strategic diversions.  iv) Signs displaying an incorrect message.	2 hours	24 hours	14 days	Visual inspection and records of existing malfunctions	13.2.1	Dynamic message sign is fully functional and Performance Requirement met.	100%
	13.3	CCTV Equipment	CCTV Systems are free from serious faults that significantly limit the availability of the operators to monitor the area network, such as: i) Failure of CCTV Systems to provide control offices with access and control of CCTV images. ii) Failure of a CCTV camera or its video transmission system. iii) Failure of a Pan / Tilt unit or its control system. iv) Moisture ingress onto CCTV camera lens. v) Faults that result in significant degradation of CCTV images.	2 hours	24 hours	14 days	Visual inspection and records of existing malfunctions	13.3.1	CCTV system is fully functional and Performance Requirement met	100%
	13.4	Vehicle Detection Equipment ITIES AND BUILDING	All equipment free of defects and operational problems such as: i) Inoperable loops ii) Malfunctioning camera controllers	2 hours	24 hours	28 days	Visual inspection and records of existing malfunctions	13.4.1	Vehicle detection equipment is fully functional and Performance Requirement met	100%

ELEMENT CATEGORY	REF	ELEMENT	PERFORMANCE OBJECTIVE	DEFEC	T REMEDY	PERIOD	INSPECTION AND MEASUREMENT METHOD	REF	MEASUREMENT RECORD	TARGET
				Cat 1	Cat 1	Cat 2				
				Hazard Mitigation	Permanent Remedy	Permanent Repair				
15) AMENITY										
	15.1	Graffiti	Graffiti is removed in a manner and using materials that restore the surface to a like appearance similar to adjoining surfaces (i) Category 1 Defect – Obscene, apparent gangrelated, or highly visible graffiti (ii) Category 2 Defect – Graffiti other than Category 1 Defect	1 hour	4 hours	3 days	Visual inspection	15.1.1	Graffiti is not present	100%
	15.2	Animals	All dead or injured animals are removed	2 hours	N/A	N/A	Visual inspection	15.2.1	Dead or injured animals are not present.	100%
	15.3	Abandoned vehicles and equipment	All abandoned vehicles and equipment are removed	1 hour	3 days	N/A	Visual inspection	15.3.1	Abandoned vehicles or equipment are not present.	100%
16) SNOW AN	ID ICE (									
	16	Travel lanes	Pretreat travel way with brine solution prior to potential snow and ice event	12 hours	N/A	N/A	Visual inpsection	16.1	Pretreat travel way with brine solution a minimum 12 hours but no more than 24 hours prior to potential snow and ice event.	100%
	16	Travel lanes	Maintain travel way free from snow and ice	2 hours	N/A	N/A	Records of all snow and ice controls	16.1.1	Response times are met for all snow and ice controls: (i) Maximum 1 hr response time to complete manning and loading of spreading vehicles (ii) Maximum 2 hrs from departure from loading point to complete treatment and return to loading point (iii) Maximum 1 hr response time for snow and ice clearance vehicles to depart from base	100%
17) INCIDENT	RESPO	NSE				l				
,	17.1	General	(i) Monitor the Project and respond to Incidents in accordance with the Maintenance Management Plan (MMP). (ii) Monitor the Project and respond to Incidents involving Hazardous Materials in accordance with the Maintenance Management Plan. (iii) Evaluate structural damage to structures and liaise with emergency services to ensure safe working environment while clearing the Incident.	1 hour	N/A	N/A	Records of all incident and emergency responses	17.1.1	Response times are met for 98% of Incidents measured on a 1 year rolling basis and no complaints from Emergency Services.	100%
	17.2	Temporary and permanent remedy	(i) Propose and implement temporary measures or permanent remedies to Defects arising from the Incident.  III) Ensure the structural safety of any structures affected by the Incident.	24 hours	28 days	N/A	Review and inspection of the Incident site	17.2.1	Performance objective met.	100%

ELEMENT CATEGORY	REF	ELEMENT	PERFORMANCE OBJECTIVE	DEFECT	REMEDY	PERIOD	INSPECTION AND MEASUREMENT METHOD	REF	MEASUREMENT RECORD	TARGET
				Cat 1	Cat 1	Cat 2				
				Hazard Mitigation	Permanent Remedy	Permanent Repair				
18) CUSTOME	R RES	PONSE		······································						
	18.1		Timely and effective response to customer inquiries and complaints: (i) Contact the customer within 48 hours following initial customer inquiry. (ii) All work resulting from customer requests is scheduled within 48 hours of customer contact. (iii) All customer concerns/requests are resolved to TxDOT's satisfaction within 2 weeks of the initial inquiry.	48 hours	14 days	N/A	Records of all customer inquires and responses	18.1.1	Performance objective met.	100%
1	18.2		Telephone line manned during business hours and 24 hour availability of messaging system. Faults to telephone line or message system rectified.	24 hours	7 days	N/A	Availability of the customer contact line	18.2.1	No instances of line out of action or unmanned.	100%
19) SWEEPIN	G AND	CLEANING								
	-		Roadway and clear zone free from obstructions and debris including at a minimum objects, luminaire poles, and tires.	2 hours	N/A	N/A	Visual Inspection	19.1.1	No obstructions and debris on roadway and clear zone.	100%
	19.2		i) Keep all channels, hard shoulders, gore areas, ramps, intersections, islands and frontage roads swept clean ii) Clear and remove debris from traffic lanes, hard shoulders, verges and central reservations, footways and cycle ways iii) Remove all sweepings without stockpiling in the right of way and dispose of at approved tip.	24 hours	3 days	N/A	Visual Inspection		No buildup of dirt, ice, rock, debris, etc. on roadways and bridges to accumulate greater than 18" wide or 1/2" deep.	100%
	19.3		i) Keep the right of way in a neat condition, remove litter regularly. ii) Pick up large litter items before mowing operations. lii) Dispose of all litter and debris collected at an approved solid waste site.  REMENT TABLE DURING CONSTRUCTION	24 hours	3 days	N/A	Visual Inspection		No more than 30 pieces of litter (rural) and 50 pieces of litter (urban) per roadside mile shall be visible when traveling at highway speed.	100%

<sup>1. &</sup>quot;Cat 1 Hazard Mitigation" shall be an action taken by DB Contractor to mitigate a hazard to Users or imminent risk of damage or deterioration to property or the environment.

<sup>2. &</sup>quot;Cat 1 Permanent Remedy" shall be an action taken by DB Contractor to restore the condition of an Maintenance Element following "Cat 1 Hazard Mitigation" of a Category 1 Defect: (a) to the standard required for new construction; or (b) to a condition such that the Target is achieved for each "Measurement Record".

<sup>3. &</sup>quot;Cat 2 Permanent Repair" shall be an action taken by DB Contractor to restore the condition of an Maintenance Element for which a Category 2 Defect has been recorded: (a) to the standard required for new construction; or (b) to a condition such that the Target is achieved for each "Measurement Record".