

I-45 NHHIP Segment 3B-2 **Overview**

For additional information about the project, visit us online at: www.txdot.gov/nhhip

To view this exhibit in other languages, please scan the QR code here:

Para ver esta presentación en otros idiomas por favor escanee el código OR aquí:





GENERAL OVERVIEW

PACKAGE 2, I-69 BETWEEN SH 288 AND I-45 SOUTH (3B-2)

- Estimated Construction Cost: \$695.5M
- Construction anticipated to begin in 2025.
- Opportunity for arch bridges to incorporate signature design reflecting community input



RECONFIGURE STREETS TO PROVIDE STANDARD INTERSECTIONS, ENHANCED STREET OPERATIONS AND SAFETY IMPROVEMENTS.

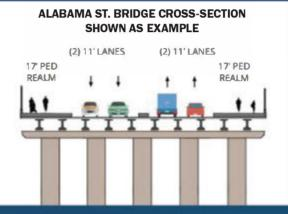
- Make Chenevert a two-way street from Holman St to Elgin St.
- (1B) Change the street grid along Jackson St. and
- Would no longer serve a transportation
- Build a new detention pond to mitigate

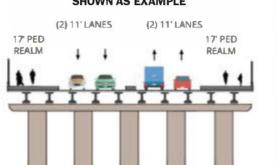


ARCH BRIDGES

To facilitate connectivity between Midtown and Third Tuam, and McGowen Streets. These new bridges will cross I-69 between the current SH 288 and I-45 Emancipation Park and Houston Community College-Central Campus.

The three arch bridges will mirror the aesthetic of Houston's noteworthy series of I-69 bridges from Hazard Street to Montrose Boulevard, and will include dedicated pedestrian and bike lanes to enhance safety for all transportation modes.





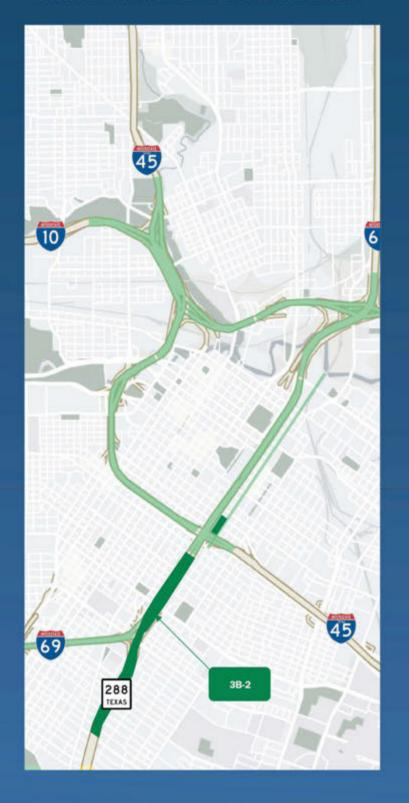
PEDESTRIAN REALMS

Provides enhanced bicycle-pedestrian realm

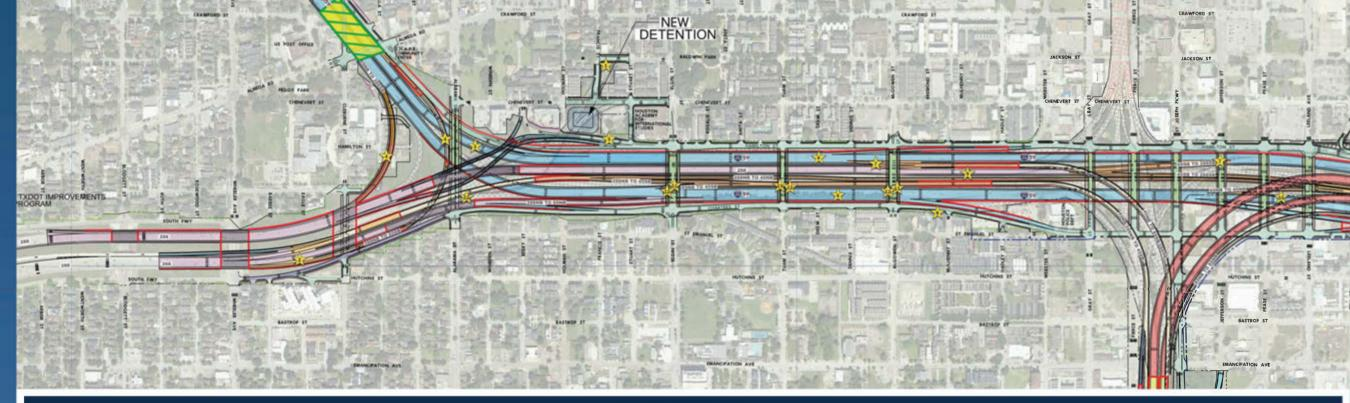


Scan the QR code to view the Art of the Possible: Arch Bridges & Caps

SEGMENT 3B-2 PROJECT MAP



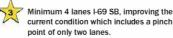
3B-2 AFTER NHHIP 3A & 3D CONSTRUCTION COMPLETE



KEY INFORMATION



improving operations and enhancing safety.



Jackson Street directly to SH 288. 3B-2 revises ramp access which aligns with driver expectations. Ramp



increased distance between the I-69/SH 288 decision point and I-45/I-69 ramp, improving traffic operations



improving the current condition which includes a pinch point of only two lanes.



Minimum 4 lanes I-69 NB, improving the point of only two lanes.



Reconstruct Direct Connectors between I-69

